Reimagining transport in the West Midlands:

<u>₹</u>

COLE CID

Local Transport Plan Draft Core Strategy





Contents

Foreword
Introduction
Our Aims
Motives for Change
Reimagining transport
Behaviour change
Citizen focussed mobility 12
The Vision
Our mission
The vision for travel
Places
Our Approach
Our Approach
A plan that works for all places
A plan that works for all places 23 A long term plan that starts today 25
A plan that works for all places 23 A long term plan that starts today 25 A plan to avoid a car-led recovery 26
A plan that works for all places 23 A long term plan that starts today 25 A plan to avoid a car-led recovery 26 A plan that makes an impact 27
A plan that works for all places23A long term plan that starts today25A plan to avoid a car-led recovery26A plan that makes an impact27A dynamic plan in the hands of communities29
A plan that works for all places23A long term plan that starts today25A plan to avoid a car-led recovery26A plan that makes an impact27A dynamic plan in the hands of communities29A plan that ensures a just transition30
A plan that works for all places23A long term plan that starts today25A plan to avoid a car-led recovery26A plan that makes an impact27A dynamic plan in the hands of communities29A plan that ensures a just transition30Our Actions31
A plan that works for all places23A long term plan that starts today25A plan to avoid a car-led recovery26A plan that makes an impact27A dynamic plan in the hands of communities29A plan that ensures a just transition30Our Actions316 Big Moves32

Public transport that connects people and places	
A resilient transport network	
Delivering a green revolution	
	•
LTP Development	
Sustainability throughout plan implementation	
Working together	
Prioritising and resourcing our efforts	

Throughout this document, particular statements have been highlighted in boxes like this one. These statements constitute the primary policies of this Local Transport Plan Core Strategy.

•	•	•	•	•	•	•	•	•	42
•	•	•	•	•	•	•	•	•	45
•	•	•	•	•	•	•	•	•	48
•	•	•	•	•	•		•	•	51
•									52
	•	•	•	•	•	•	•	•	
•	•	•	•	•	•	•	•	•	52

Please visit https://www.tfwm.org.uk/whowe-are/our-strategy/WMLTP5 for further information about this draft LTP core strategy, including how to provide feedback on it and engage.

Also, please visit our MROC website if you want to register to be a part of our Market Research Online Community and have your say in a range of conversations about transport.

Foreword

As well as being at the heart of the UK's transport network, the West Midlands is at another kind of crossroads; one at which there is an opportunity to build back better from the COVID-19 pandemic, to ensure we can carry forward the reputation for economic success the region has built in the new millennium while improving the impacts of transport on our towns, cities and local communities.

This document is the Core Strategy for the fifth Local Transport Plan (LTP) for the West Midlands. It sets out the overall aims, vision and approach to guide the development and delivery of transport policies until the end of 2041. The plan seeks to address the challenges and opportunities currently facing our transport system. The decisions we make now about how we plan, invest in and manage our transport system will affect us all, as well as deciding what legacy we leave for future generations.

Over the past few years, the West Midlands has seen substantial improvements to its transport network. The West Midlands Metro has been extended through Birmingham city centre and a new line is under construction in the Black Country, connecting Wednesbury with Brierley Hill. We are improving our railways, with improved and new stations planned at Perry Barr, Darlaston, Willenhall, Aldridge and the revival of the old Camp Hill line. Fleets of electric buses are taking to the streets in increasing numbers. And our active travel revolution is well underway, with new cycling and walking routes springing up across the region.

After decades of underinvestment, our region is

beginning to turn things around. But significant challenges remain in tackling the defining issues of our time, such as climate change, air quality, our health, and now our economic recovery from the pandemic. The climate emergency presents a particularly unique challenge in that there is a definitive pace of progress that needs to be made, otherwise we will lose the ability to prevent escalating harm.

To enable economic recovery means improving people's access to opportunities. If we carry on our current path, trends suggest that we are heading towards a car-led recovery. That won't help the over 25% of our households without access to a car, or the West Midlands, and one that is in the hands of our many others for whom car ownership is a huge part of household spend that they can ill afford. We also know the negative implications this has on health, safety, air quality and climate change. We therefore need a collective effort to tackle these issues and encourage people to change the way they travel.

Managing demand will be critical to enabling behaviour change, and will provide the means to improve alternative modes of travel. We want to create a transport system where these alternative modes become the automatic first choice for residents. Cars will be needed and will be a critical part of our transport system for many years. However, they don't have to be the daily default choice that they are for many today. When needed they could more often and more easily be shared or drawn from a car club to get a safer zero emissions vehicle. This can save people money and help save the planet.

Whilst national policy measures do not currently address demand management, there are measures that are within our hands that we can implement at the local level now. Whilst some of these measures are considered more challenging and difficult to implement, we need to recognise the wider benefits that they can bring to local businesses, communities and residents.

We recognise that the plan will need to evolve and adapt over its lifetime, to account for changes to national policy and if it is going to meet the required outcomes. This Plan therefore proposes a new dynamic approach to transport planning in the communities. The Plan is focussed on 6 Big Moves which have been framed to target the benefits we want from a better transport system.

We will build on our City Regional Sustainable Transport Settlement (CRSTS) programme and have ensured that our 6 Big Moves and objectives align with this. The major infrastructure development within the first five years of this plan will be predominately be delivered through the CRSTS programme.

In developing proposals, we will be putting policies, measures and interventions to the people, to allow them to shape what they want the future to look like on their street.

So please engage and let us know what you think, so that together we can build a transport network that will serve our region for decades to come.



Andy Street

Mayor of the West Midlands

Councillor Ian Ward

Portfolio Lead for Transport Leader of Birmingham City Council

Introduction



Our role

The West Midlands Combined Authority (WMCA) is a special type of local authority. Its statutory administrative functions apply to the seven metropolitan boroughs of the West Midlands. One of WMCA's key statutory roles is being the Local Transport Authority and through Transport for West WMCA and the seven city and metropolitan Midlands (TfWM) it must produce a Local Transport Plan (LTP) for the area.

The LTP must set out policies to promote safe, integrated, efficient and economic transport to, from and within the area as well as plans to implement those policies.

borough authorities (councils) are legally required to deliver this plan through the use of all their powers and functions.



Transport is critical for a prosperous society. People need to travel, and goods need to be delivered. However, there are balances to be struck in how mu the transport system can accommodate the diverse competing needs of individuals and businesses.

The recent COVID-19 pandemic has hit the region hard. We need a transport system which will help g our region back on track and unleash its potential b improving access to opportunity for everyone. Tran systems can help economic growth by improving connections to workplaces and unlocking sites for development. It can also create more attractive place in which to do business and give more people acce the skills, education and training they need. The We Midlands economy supports a wide range of busin from traditional manufacturers to hi-tech innovator they all rely on transport.

The economic impact of the pandemic has been m severe in the West Midlands than elsewhere in the UK. That's because much of the local economy relie on exports which went into decline as a result of th COVID-19 crisis. But our economy is resilient and has many strengths within certain sectors, includin automotive, manufacturing, leisure and hospitality. These sectors will enable a strong and fast recover to happen and it's crucial that the transport system supports all sectors to recover.

nuch se and get by nsport	access what they need to thrive and support economic growth, it can result in issues, such as emissions that pollute the air we breathe and cause climate change. The recent COP26 summit made it clear that we must urgently scale up action to respond to the threat of climate change to have a chance of limiting global warming. Transport is both a big part of the problem, but also a part of the solution. This plan highlights the need for urgent action to change things for the better.
	There are also equality issues because transport might
ess to	benefit some people whilst marginalising others. When
Vest	planning transport, balances of the positive and negative
nesses	impacts on people, communities and places need to be
ors and	considered.
nore e ies he	Our Green Paper 'Reimagining Transport in the West Midlands' started a conversation with people, business and key stakeholders on the challenges and opportunities facing the region, helping us to pin down what a better future transport system looks like and what we need to do to get there.
ng	This document is the proposed Core Strategy for the
v.	fifth LTP for the West Midlands. It sets out the overall
ry	aims, vision and approach to guide the development and
n	delivery of transport policies until the end of 2041.

But while making it easier to travel can help people



Motives for Change

WMCA's goal is to deliver a deliberate and socially purposeful kind of economic growth – measured not only by how fast or aggressive it is; but also by how well it is shared across the whole population and place, and the capacity of our environment to sustain it. This is Inclusive Growth.

Delivering Inclusive Growth will mean that we are meeting our social needs, economic ambitions and our responsibilities to the environment in a balanced way.

It also means that all citizens can shape, contribute and benefit from the advancement of the region.

Our objectives for this LTP (see right) are framed around 5 Motives for Change. These are five areas where changing transport could help us better support Inclusive Growth by improving the impacts of transport on people, and the places and environment on which they depend.



Motive for Change	Current issues				
Sustaining	The West Midlands has experienced strong economic growth and investment in recent years; we want to leverage transport to sustain this success and to ensure everyone can benefit and participate.				
economic success					
Creating a fairer	The way our urban environment has been retrofitted and developed to suit lifestyles that revolve around the car has resulted in significant disparities in access. Those without access to a car have fundamentally less access than those who can access	Fair access opportunity usable and a			
society	a car. There are particular groups who are much less likely to have access to a car, including younger people, women, those who are on lower incomes and those from ethnic minority backgrounds.				
Supporting local communities and	As traffic and car ownership have increased, motor vehicles have become increasingly dominant in our streets with the majority of space being made available on them. This has harmed the quality of places and limited opportunities to use streets for wider functions that can enrich people's lives.				
places					
Becoming more active	We can make our region more safe and convenient for walking and cycling to help people make more local trips and change how they're making short trips. This is an opportunity to sustain healthier habits and support local economies. It will require changing the street environment to one where people feel safe with direct and convenient routes for travel without a car.	Physically a opportunitie will improve healthy lega			
Tackling the climate emergency	WMCA has adopted an ambition for the region to be net-zero by 2041. Transport accounts for a large proportion of greenhouse gas emission across the region and reducing them is imperative. A lot of work is needed to change the way we travel and push towards greater electrification of our transport sector. Given the time that this will take, early momentum and action will be key to helping WMCA reach its net-zero target.	Transport D well as com reducing tra *WMCA's de			

Objectives

conomy - We will inclusively grow our economy by making it easier to travel in reduces the economic costs of transport's negative impacts and maintaining rk, improves the reliability of the network, improves the health of the and levels up access to opportunities for those who are less mobile to enable rticipation in the economy.

narket transformation - We will support industrial transformation of the actor to position the West Midlands as a global leader in future transport by local transport market that enables innovation, development and deployment rt products and services that best support Inclusive Growth.

s - We will improve social mobility by improving equity of access to by by ensuring everyone, regardless of personal circumstance, has safe, I affordable travel choices that enable them to prosper.

ets - We will reduce the negative external effects of transport on people's wellbeing by improving road safety, reducing air pollution, and reducing

ess - We will strengthen local communities and economies by improving inable travel connectivity and removing severance within and between hoods by sustainable means to provide better access to local opportunities

communities - We will strengthen communities by reducing the dominance ehicles in local neighbourhoods to enable repurposing of streets.

active - Enable safe, convenient and accessible walking and cycling ties, to increase active travel for whole journeys or as part of journeys. This we the health, wellbeing and productivity of people today as well as leaving a gacy for future generations

Decarbonisation - We will protect the future of our own community as mmunities around the world from the effects of climate change by rapidly ransport carbon emissions at a rate consistent with WM2041*. decarbonisation policies.

7

Reimagining Transport

Our economic and social success depends on what people and organisations can access. Physical mobility is only one factor that affects this; it is also affected by where we need to travel to and from, and whether we can remotely access opportunity using telecoms (such as the internet).

During the pandemic, our physical mobility was constrained in order to protect public health; for example we were told to stay at home where possible and not to travel across borders. We saw that people adapted by accessing what they needed more locally and by using technology to work from home, speak to their doctor, and order supplies to their home.

Building back better from the pandemic means we need to reduce the harmful impacts of transport on people, places and the environment, while ensuring we improve access equitably.

In determining how our LTP measures affect accessibility, we will seek to understand this by considering how accessibility is affected by the transport system, the way land is used and telecommunications.

The way we assess accessibility will not just account for the availability and qualities of infrastructure, it will also account for the capabilities and concerns of different people. Even though access is affected by more than just transport, physical mobility is a key component of it. There are many ways of being mobile using today's technologies that will help us address our Motives for Change and wider aims.

Aside from travelling less and increasing the segregation between people and traffic, there are two universal ways to reduce the impacts of vehicles and traffic:

- Use vehicles with higher occupancy; and/or
- Use more energy efficient vehicles (by reducing power, weight, and/or speed).

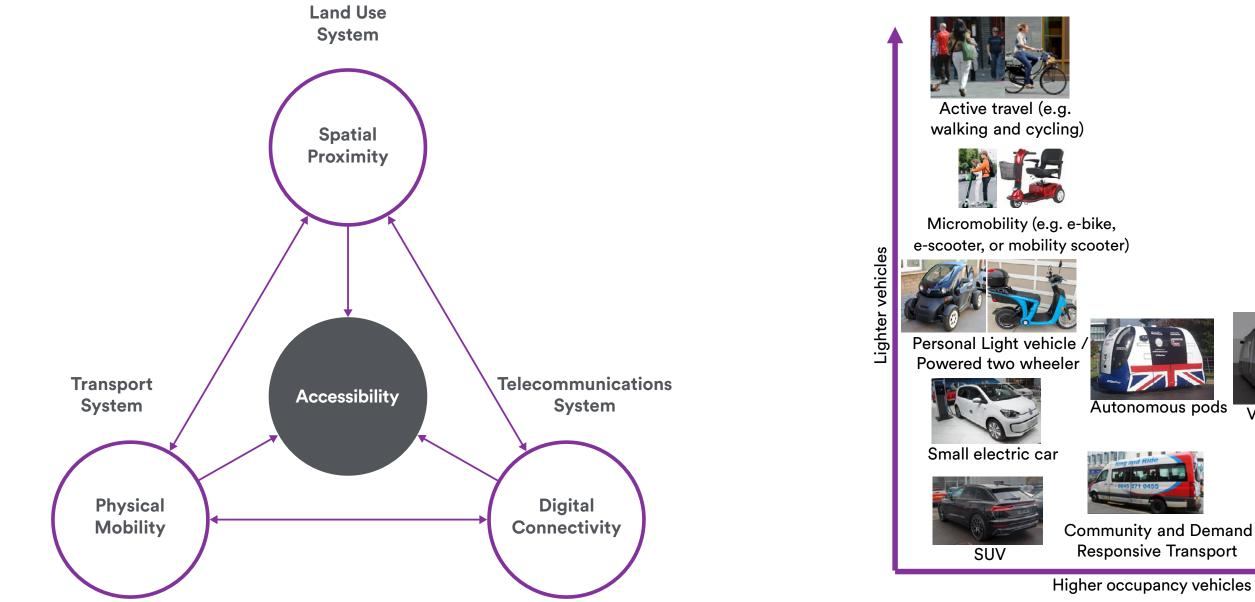
This provides us with a basic framework for our LTP of mobility options that can help us enhance our physical mobility to provide better access to opportunities whilst reducing the negative impacts of travel. There are three primary changes to the transport system that will help us understand whether we have struck the right balance between providing access and managing the impacts of transport that is needed to address our Motives for Change.



We have lots of options for accessing what we need

The "Triple Access System" describes how accessibility depends on transport, land use, and telecoms.

There are lots of options available to us for changing our means of travel without fundamentally compromising access. They are all based on using higher occupancy vehicles and/or vehicles that consume less energy.





Very Light Rail



Bus, rail and tram

Behaviour Change

The behaviour changes that are needed to make progress against our Motives for Change are described by the "avoid, shift, improve" framework. Our actions will be designed to result in behaviour change across this framework.

Avoid

Avoiding travel - for example by accessing services online and consolidating trips we make;

Shift

Shifting travel - to places that are more accessible by sustainable modes of transport, such as cycling, walking or public transport and travelling by those modes; and

Improve

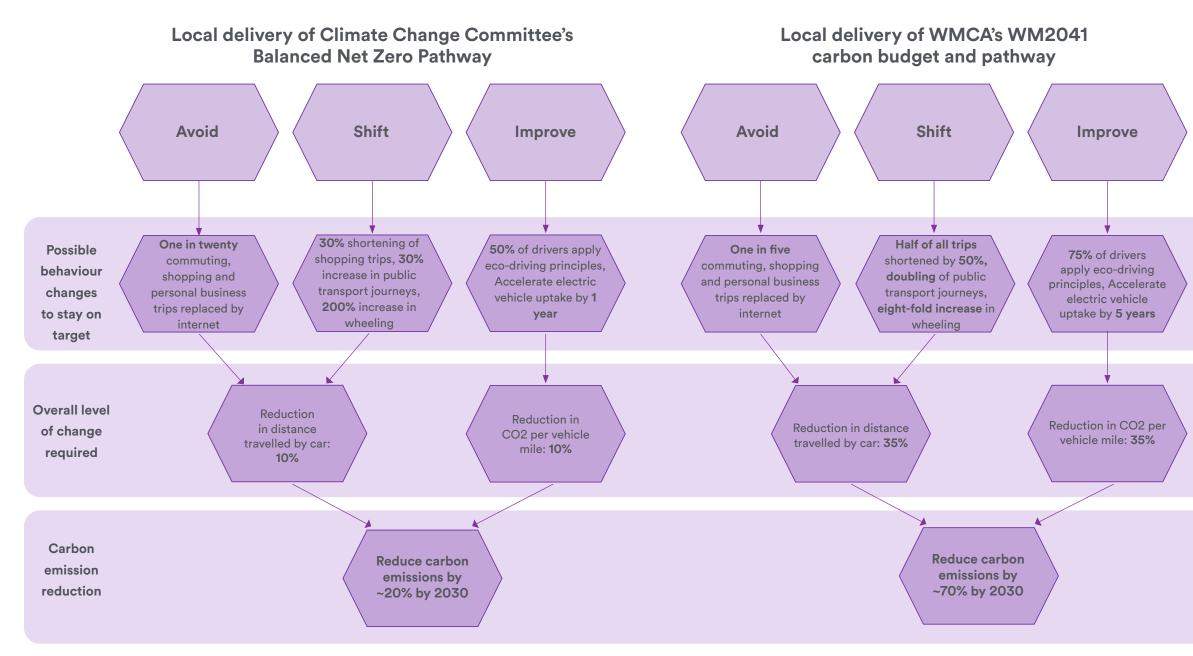
Improve travel - by designing out emissions and other impacts from the vehicles we use and tailoring their use, for example by adopting zero emission vehicles (such as electric/hydrogen vehicles).

The need for behavioural change towards sustainable travel is not new, most people understand that our overreliance on cars has caused us issues and resolving these issues would mean using cars less. However, like eating right and exercising, this can be easier said than done in the region as it stands today.

The climate emergency is a unique motive for us that makes the need for change more urgent; unlike our other motives, the global climate emergency is an issue which requires a definitive pace of progress, otherwise we will lose the ability to prevent escalating harm.



We have translated the need for urgency into the scale of change of behaviours that will need to be delivered in the next 10 years both to meet Government's commitments and our local WM2041 commitments (see below). We will assess our progress against this scale of change as we deliver the LTP.



These required shifts for passenger travel are relative to travel demand and fleet composition predictions for 2030 and they are additional to key national policy proposals to stop the sale of petrol and diesel cars and vans by 2035.

Before the pandemic distances travelled by cars were projected to increase by 15% between 2019 and 2031. The future is less certain now, however, demand to travel by car has recovered more than other modes. As our population grows and as the economy recovers it is expected that distances travelled by cars will continue to grow unless action is taken to change this.

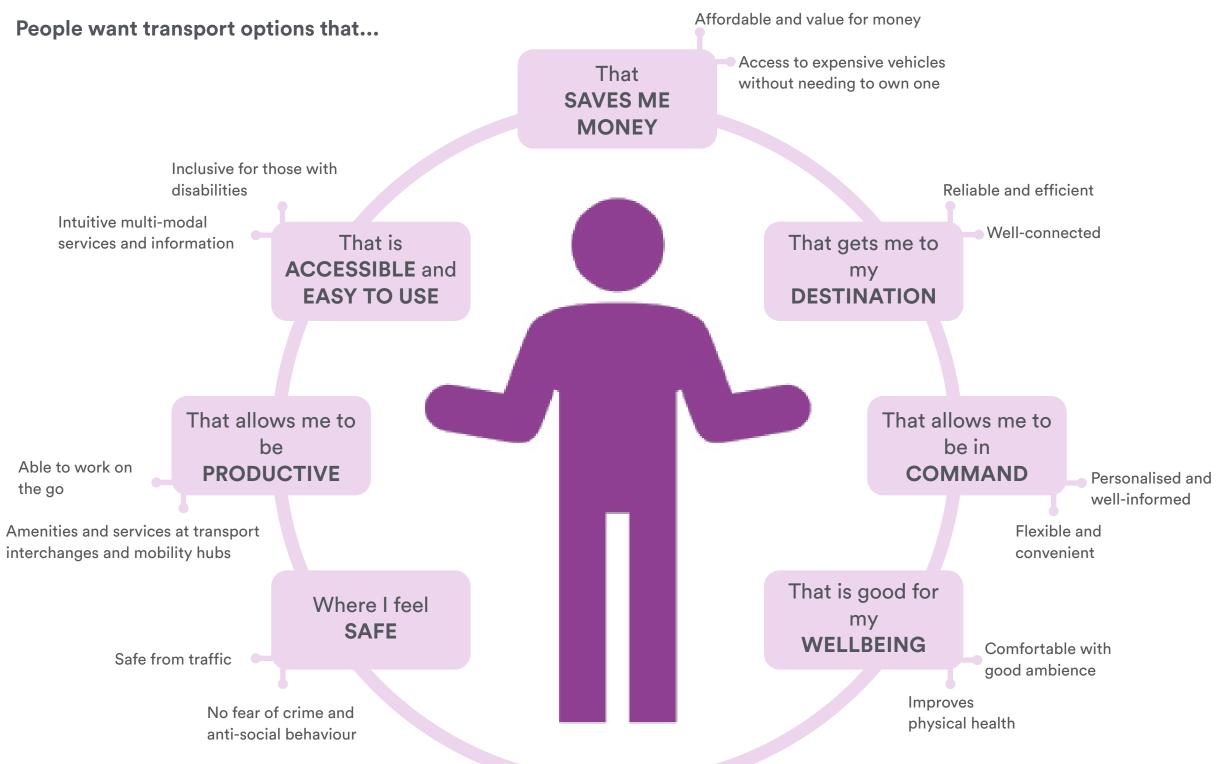
Delivering a reduction in these distances will need us to disrupt long standing assumptions that economic growth and population growth go hand in hand with more car use. Even though these assumptions exist, there's no fundamental reason why our region's economy can't grow without an increase in car travel; and it would be needed to deliver Inclusive Growth. We would have to do things differently to change course and this is part of building back better. However, national policy to manage demand using national not only local policy levers would be essential to this.

Citizen Focussed Mobility

It is important that this LTP delivers for the people of the West Midlands. From recent studies we have a good understanding on what factors influence the way people travel.

We acknowledge that these factors are important to travellers and will be accounted for throughout the development and delivery of the LTP and its implementation proposals.

Achieving a good customer experience will be integral to the success of the proposed measures we wish to introduce as part of this LTP. This will help to influence consumer choice and make sustainable transport choices an obvious and viable option for travel.



The Vision



What we want to achieve for the people of the West Midlands

Supports our growing economy and connects you to it

Benefits for Everyone

Bern

By enabling our transport innovators to test and develop new products and services and ensure businesses have access to the people and markets they need to grow.

Protects your family's future

Because your children have safe places to play, walk and cycle outside and be more independent. Our transport choices will also be clean to use with minimal damage to our environment.

for Everyone

Gives you better quality of life and places

Because safe, quiet and better street design will mean you can be more active and enjoy spending time outside.

"Using the big ideas of the people and businesses of the West Midlands, we will show the world how we reimagined and decarbonised our transport system."

"Our choices will create safe, reliable and affordable connections for everyone that are healthy, sustainable and efficient. This will create great places where generations will thrive."

Flerione affo de trav

yo anoviavia 101 214 012 00 wh

elivers you ordable and ependable vel choices	By providing safe, simple and reliable connections you need without having to own a car.
nefits for Everyone	
mpowers u to decide at happens your street	By working with your community to understand the problems you face and giving you a stronger voice as we find the solutions.

The vision for travel

Within the lifespan of this plan it is not envisioned that people will stop using cars, but a key aim is to reduce distances and trips made by car, and the more we do this, the better we address our aims.

However popular the car is, there are significant barriers to gaining access to one, including the costs of ownership, maintenance, insurance and gaining a driving licence. Similar issues apply to motorcycles.

Whilst we expect private motor vehicles to play an important role in our future transport system, we still envision a system where everyone can thrive without a driving licence and the need to own an expensive vehicle – a system that better caters for the 1 in 4 households in the West Midlands who do not have access to a car.

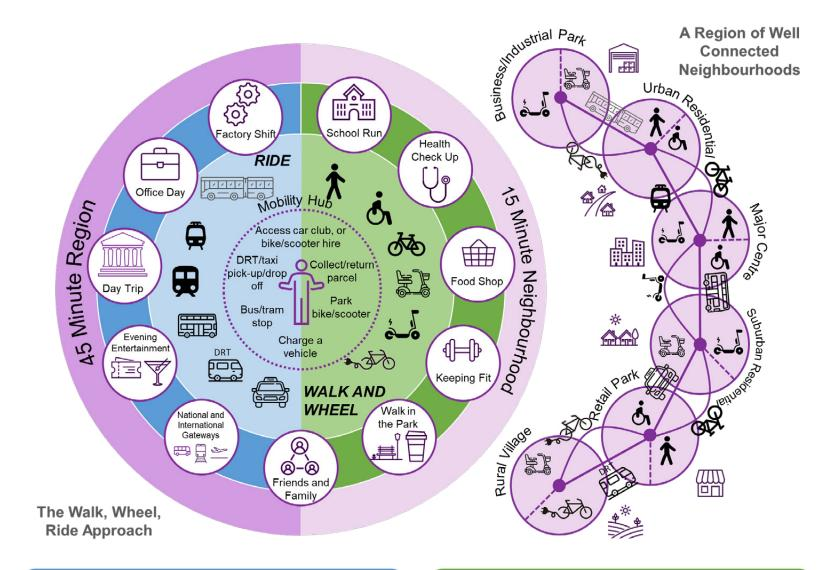
We have conceptualised what this could look like with our vision for 15 minute neighbourhoods within a 45 minute region. The vision is based on a combination of walking, wheeling and riding - travel options that require neither an expensive private vehicle or a full driving licence.

It means that a good range of services in our neighbourhoods can be accessed by "walking or wheeling" in a round trip of no more than 15 minutes, and a good range of places across our region to undertake work, leisure and socialising can be accessed by "ride" modes within a 45 minute trip.

These modes will be supported by options to access cars and vans without owning a vehicle and underpinned by mobility hubs that bring transport services together to create transport interchanges with greater amenity.

By creating well-designed walkable and wheelable neighbourhoods with appropriate mixes of land uses, connected through high quality public transport, we can create more healthy, liveable communities.

This vision is not meant to be prescriptive; we recognise that everyone travels for different reasons, to different places and using different modes, and places themselves are different meaning that what works in one neighbourhood might not work in another. But it does represent something to aim for where everyone will have decent options to access what they need.



Ride modes



	Walk and wheel modes			
	*	Walking		
	હંત	Using a wheelchair		
	ক্ষ	Conventional pedal cycle		
	<u>F</u>	Mobility scooter		
ouses & Ride) ailing)	المنه الحرج	Micromobility - fully electric or electrically assisted light vehicles such as e-scooters and e-bikes (noting that these are not currently generally permitted on public highways)		

City and Town Centres

Carry-on as we are

Congested centres which support some improvement in active travel and micromobility

- ZEVs now make up the majority of the fleet but cars still dominate the city centre
- Cycling has become more popular, though routes aren't segregated
- E-Scooters are popular but often come into conflict with pedestrians on the pavement
- Increased congestion through the city centre often means public transport services are delayed



Meet Anita..... she is 35 and lives in Bilston on the outskirts of Wolverhampton in a terraced house. Anita works part-time and is a single parent with two children. She works in the city centre at a shoe shop. Each day she has to drop off and pick up her children. She is often tired and frustrated as she is late picking up the children due to heavy traffic in the city centre.

Vibrant centres which support diversity of activities and people

- Deliveries by cargo bikes or small electric vehicles
- Public transport efficiently connects to the region
- Digital working spreads transport demand more evenly throughout the day
- Space for active travel prioritised
- Reduced traffic makes for quieter and safer environment



In 2030, Anita has a new job at a sales company on the other side of the city. Previously, Anita would not have considered working that far away, but the electric bus is now much quicker due to priority bus lanes and there is less traffic on the road. This has opened up a lot of new opportunities for Anita. Anita switches to another electric bus at a mobility hub in the city centre where she picks up a coffee, which she gets for free from a voucher from her annual subscription to the TfWM app.







Local High Street

Carry-on as we are

Designed to accommodate the private car

- Street design remains unchanged with on-street parking and traffic running through the centre
- On-street electric vehicle charging points have increased, however this has made pavements more cluttered
- Cycling and micromobility has increased but this often comes into conflict with pedestrians on the pavement and traffic in the carriageway as there are no segregated routes



Meet... Silvia, she is 60 and lies in Dudley town centre in a flat. This morning she is frustrated as she has been waiting over 20 minutes for the bus, which means she is going to be late for her hospital. It begins to rain, so Silvia decides to hail a taxi as there is no shelter at the bus stop. Whilst waiting for the taxi, a teenager on a e-scooter nearly hits her as he is busy looking at his phone. Silvia chats to the taxi driver about how bad the traffic is getting in to the town centre and she eventually makes it to her hospital appointment 45 minutes late.

Designed for local activities

- Street design prioritises accessibility regardless of age or ability, green space, walking and public seating
- Local shops and services, and co-working spaces reduce the need for longer journeys
- Street connectivity is supported by active and shared travel, including bike and scooter hire, car cubs and ride hailing all accessible via one app
- Cargo delivery bikes are now a common sight



In 2030, Silvia decides to take a leisurely walk on her way back from her local community group. She stops at one of the benches along the way to admire all the bees that are attracted to the new planting that's been put in alongside the new area of shared space. Whilst sitting down, Silvia reflects on how nice it is to see more families walking and cycling in the town centre compared to a few years ago. She also reflects on how safe she now feels with far more people about.





Rural Living

Carry-on as we are

High car ownership and limited public transport options

- Car ownership is very high with all houses having at least one car in the driveway, however most vehicles are now ZEVs
- Cycling still feels unsafe as the country lanes are badly lit and cars still drive very fast
- Lots of people choose to work from home as you now need to pay for parking in the city centre but the bus service does not provide a viable alternative
- Demand response transit provides access to local areas as an alternative to the bus




Meet... Marcus, he is 65 and lives in Hampton in Arden, Solihull in a detached house. Marcus is retired. Marcus is a proud owner of his diesel 4 × 4. Marcus loves cars and drives pretty much everywhere. This morning he is reading the newspaper which includes an article on electric cars. Marcus is aware that he may need to start thinking about switching to an electric vehicle at some point, but currently doesn't have any incentive to.

Connected and convenient

- Sustainable travel brings convenience, health benefit and reconnects people to nature
- Travel intensity is reduced by access to services online or nearby
- Active travel, taxis, and bus routes provides cleaner and more agile local connections
- Rural mobility hubs host zero emission community car hire and park and ride to quickly reach destinations
- Information is readily available to sustainably support lifestyle choices



In 2030 the ULEZ has been introduced, so Marcus has swapped his diesel car for an electric vehicle, which he can charge on his private driveway. Marcus' grandchildren are coming over for the afternoon and as it is a sunny day, he decides to take them into town. Due to the distance into town, Marcus has invested in a few electric bikes which he keeps in the garage. There is now a segregated cycle route, so Marcus does not feel nervous cycling with the children.





Modern Suburban Neighbourhood

Carry-on as we are

Change course

Car dominated neighbourhood

- Suburbs have changed very little, new housing continues to be built with the car owner in mind
- Public transport options are limited
- On-street parking on residential roads continues to be a problem
- Roads are not considered safe for pedestrians and cyclists as roads are used as a rat run to avoid congestion on the main roads
- E-scooters are popular with younger people to travel to local centres



Meet... the Thompsons, they live on the outskirts of Solihull in a semi-detached. Due to increased traffic on the main roads around Solihull, more drivers have taken to using the Thompson's neighbourhood as a rat-run. Peter and Sarah are particularly concerned about the safety of their local roads and do not feel comfortable letting the children walk or cycle to school. As they live in a relatively rural area, public transport provision is poor. They also don't like the children to play out on the street after school due to high levels of on-street parking on pavements and green verges.

Safe for living and working and playing

- Attractiveness is enhanced with spaces designed for health, wellbeing and recreation
- Working and shopping from home frees up time for family, friends and accessing local centres
- Community car clubs and less travel remove the need for car ownership
- Cost savings can be invested locally



In 2030, the Thompson's now live in a low traffic neighbourhood. Peter and Sarah now feel confident letting the children play in the street. Peter now works from home 3 days a week, and today he needs to go and pick up a parcel which is delivered to the parcel storage unit at the local community centre. He walks there in 5 minutes and is then back at home to start his virtual conference call at 9am. At the weekend, they are planning a trip down to London. For the Thompson family, planning ahead is essential. Sarah uses the TfWM app to buy tickets for all the family to get them from home to South Kensington tube station (including the bus, HS2 mainline and tube).









Older Urban Neighbourhood

Carry-on as we are

Cluttered Streets

- Pavements are cluttered as parking on the kerb continues
- Increase in the uptake of electric cars and vans but charging points make the pavements more cluttered
- Congestion through the neighbourhood continues and delivery vans often find it hard to park causing queuing
- There has been an Increase in uptake of cycling ad micromobility but there is often conflict with pedestrians on the pavement and traffic on the carriageway



Meet the Patels... they live in Aston in a semi-detached house. Pia and Raj work full-time with three children. The Patel parents, Pia and Raj are concerned about the safety of their son walking to school, so Pia takes him in the car. Pia struggles to find parking near the school so sometimes parks on the kerb while she takes him in. Recently, another Mum is frustrated as she has to walk in the road because she can't get her pushchair past all the parked cars on the pavement.

Social Streets

- Streets are designed for people to connect, including safe spaces for children to play
- Online shopping is delivered by cargo bike or electric van
- Bike lanes and public transport make it easy to travel further when necessary
- Car ownership reduces alongside the shift to ZEVs, with positive impacts on mental, physical health, and frees up space for other activities



The Patel's have now got three children and their youngest is still at primary school. They got rid one their cars and have switched their remaining one to a small electric car. The family didn't bother investing in a larger car as when they need one to go and visit family, they use a car club. Pia walks her youngest to school and is happy to let her scoot ahead as their street now falls within Aston's low traffic neighbourhood. There is still some parking outside the school, but you now need to pay to park so Pia would rather save the money and walk. It also means that she can get in 20 minutes of exercise before work.





Main Road

Carry-on as we are

Supporting highly trafficked main roads

- Congested main roads often with queues
- Lack of segregated bus routes which causes delays to services
- Emergency services often get stuck in traffic
- E-scooters are popular but lack of segregated route means they often conflict with pedestrians on the pavement




Meet... Sam, he is 22 and lives in Birmingham city centre. He lives in rented accommodation on a main road and is a junior nurse at Birmingham Children's Hospital. Today, when he wakes up it is raining, so he decides to catch the bus to work. There is a lot of traffic and he starts to become irritated as he is going to be late for his shift again. He sees an ambulance stuck in the traffic and becomes more frustrated as he knows how urgent it is for his colleagues to be able to get to patients quickly. At the end of his shift, it has stopped raining so he decides to take an e-scooter from the local hire facility near the hospital. He is very tired and nearly collides with an old man on the pavement.

Supporting a broad range of mobility choices

- Walking, cycling, wheeling and public transport prioritised and connected to support personalised travel choices
- Quieter, cleaner and more accessible streets to support more dynamic workplaces and leisure activities
- Vehicles able to communicate with each other improves safety
- Pot holes are detected and fixed before they appear



In 2030, Sam has subscribed to the TfWM app and pays a subscription fee that gives him access to all modes of shared transport across the West Midlands. He has calculated that the convenience means he no longer needs to own a car. Sam travels to work based on the advice provided by the app on his phone - this can vary depending on his shift, the weather or any incidents in the area. He decides to cycle home from work today, and books via the TfWM app so that a bike is automatically reserved from this at the hospital. Sam cycles home on the dedicated cycle and walk greenway and drops the bike at the bike share hub nearest his home.





Our Approach



A plan that works for all places

The West Midlands is home to nearly 3 million people with a range of diverse communities and places; what works in a modern estate with driveways and cul-desacs might not work in a terraced street with no offstreet parking, and what makes sense in a city centre might not make sense in a village's high street.

We are clear that a "one size fits all" approach to delivering the strategy is therefore not appropriate. A range of solutions will need to be developed and tested, with engagement with local communities and businesses being an essential element of any new proposals.

Working in partnership with our local authorities we will produce Area Strategies for the Black Country, Birmingham, Solihull and Coventry to apply the policy principles and interventions of the Core Strategy with a more detailed understanding of places.


We will enable different plans to be drawn up for different places but we will foster and encourage collaboration to solve the problems in places that face similar challenges.

We will develop these strategies with local authorities, ensuring that the identification of the measures needed will be problem-led rather than solution-led.

Diversity of places

The way people travel is different in different places across our region. This is because of a complex range of factors relating to the people, function, form and setting of places. It's important to understand that just as travel is different across the region today, it will be different in future. Our plans must reflect this.

There are many different kinds of places across our area. None of our boroughs are characterised by one kind of place; they all have a diversity of places within them. No two places are exactly alike, but there is commonality in different urban and rural environments found across our region. There are great opportunities to share learning and to develop solutions that can work across the region in places that share common features.



We will develop Area Strategies with local authorities, ensuring that the identification of the measures needed will be problem-led rather than solution-led.

Area strategies will include plans to solve the challenges of different kinds of places, covering:

- Neighbourhoods;
- Corridors; and
- Centres

The people of places	who u
The function of places	what c
The form of places	what a
The setting of places	How d
The character of places	What a this pla

- Plans for these places will be based on a holistic understanding of the local context, including:
 - uses this place?
 - do people do here
 - are the key features of the urban environment?
 - does this place relate to others around it?
 - are the natural and built environmental characteristics of lace to be enhanced/protected?







Solihull

Birmingham

Birmingham is a city of over 1 million people that will continue to evolve with the arrival of High Speed 2 (HS2) and the realisation of plans detailed in 'Our Future City Plan.' For those travelling outside of the city centre car travel remains an important mode of travel whilst cycling and walking levels are improving following investment in active travel infrastructure. A Clean Air Zone was introduced in Birmingham City Centre in summer 2021 and this has helped to support the delivery of bus priority measures within the city centre and its radial routes.

Looking forward, Birmingham City Council published its Birmingham Transport Plan in 2021 which provides key principles for the evolution of transport in the city. The reallocation of roadspace away from private car together with parking and demand management measures aims to complement public transport and active travel improvements.

Black Country

The Black Country forms a distinctive sub-region on the western side of the West Midlands. The Black Country is an area of many towns and a city. The denseness of the urban area and the number of centres create particularly complex movement patterns and have led to a complicated transport network.

Travel by car remains very important, reflecting in part the complexity of the urban area and declining bus speeds. Targeted investment in the Key Route and Major Route networks remains a key focus to improve reliability alongside the incremental development of the public transport network required to improve multi-modal connectivity. Walking and cycling is lower in the Black Country compared to other areas of the West Midlands however planned investment aims to reduce short trips by car and increase physical activity.

Coventry

Coventry's Local Plan details plans to stimulate growth and meet a growing demand for housing. This rapid growth could generate a significant level of travel demand, both within the city and to and from neighbouring areas.

Coventry is a city of 370,000 people that is largely dominated by car travel. Both the total number of cars owned by Coventry residents and the number of cars per household have been increasing steadily over the long-term. Although Coventry is a relatively compact city, the number of people walking and cycling is not as high as it could be.

Looking forward, the city seeks to place innovation at the heart of its plans for economic and environmental success. Initiatives such as Very Light Rail (VLR), Electric Bus City and an Urban Air Port will complement other plans for growth including a new Gigaport to support electric vehicle growth.

Solihull has a population of over 215,000 residents across its urban and rural centres and villages. It has embarked on a strategy of 'managed growth' through the promotion of 'UK Central'. Solihull Connected provides a transport strategy which will support future development and maximise the benefits of the arrival of HS2.

More than 60% of all journeys to work made by Solihull commuters are made by car and this is increasing. Given this current position, the ambition behind Solihull Connected is to plan for balanced investment in transport infrastructure that still caters for cars, while emphasising alternatives. Walking and Cycling activity is some of the highest in the West Midlands which provides a good foundation for further investment in infrastructure to promote greater use. Solihull Connected is now accompanied by a detailed Delivery Plan which sets out key investment priority areas.

A long term plan that doesn't lose sight of early opportunities

This is a twenty year plan, but it also focusses on the changes we can make today and the early benefits they can bring, as well as the actions that will take a long time to scale up over that period.

The climate emergency is a unique Motive because it has a particular urgency and definitive scale of action required. Around the world, people are trying to prevent 1.5-2°C warming which is predicted to occur by 2030. Avoiding this means emitting no more carbon emissions than our carbon budget allows. This means we need to reduce our transport carbon emissions now and not defer action to later years.

The switch to zero emission vehicles (ZEVs), whilst positive and important, will not deliver substantial reductions in carbon emissions until closer to that date and will not address our wider aims. Earlier behaviour change is essential for doing our bit to address the climate emergency for future generations, but could also help us meet wider aims sooner for the benefit of current generations.

Some things take longer to happen than others. It took hundreds of years to build our towns, cities villages, and neighbourhoods. We can, and should, ensure that new developments are built in a way that is better suited to our future vision for travel but it will take a long time for our built environment to be renewed in this way. Similarly, it takes a long time to change and deliver significant transport infrastructure changes across our region. It also takes time for new technologies to be developed and deployed safely (such as autonomous vehicles).

consider that even though many households do not have a car, the majority do. The current importance of independent mobility using a personal vehicle cannot be understated; in spite of current issues it is embedded in our culture, lifestyles and the way much of our built environment, economy and society is structured.

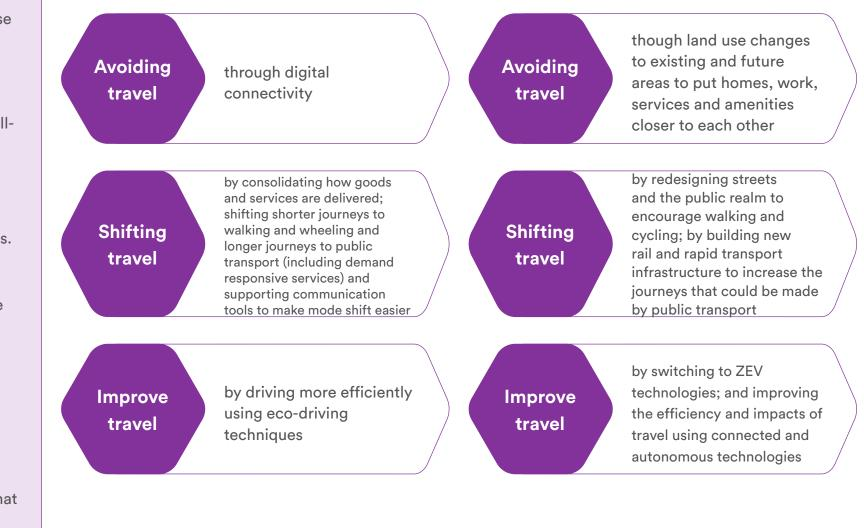
Rapid change is possible, and because of these factors it would likely need early actions that enable and encourage people to:

- Change the way that we use existing infrastructure, by making widespread smallscale changes to physical infrastructure supported by local highway regulations.
- Change how we use the buildings in our existing built environment so that people have better local provision of opportunities.
- Make best use of digital connectivity to access what we need without the negative impacts of transport.
- Use personal vehicles which have fewer impacts than cars (e.g. micromobility).
- Use road-based public transport such as buses and demand responsive transport.

These would be in addition to other actions that are focussed on longer term change.

What could change before 2030? And the long term?

We can progress actions that have an impact before 2030 to meet our commitments to decarbonise and deliver rapid transformative improvements to address the other Motives for Change. However, there will also be actions we could take now that will take time to build and will have transformative impacts beyond 2030.



To successfully rapidly change we would need to

A plan to avoid a car-led recovery

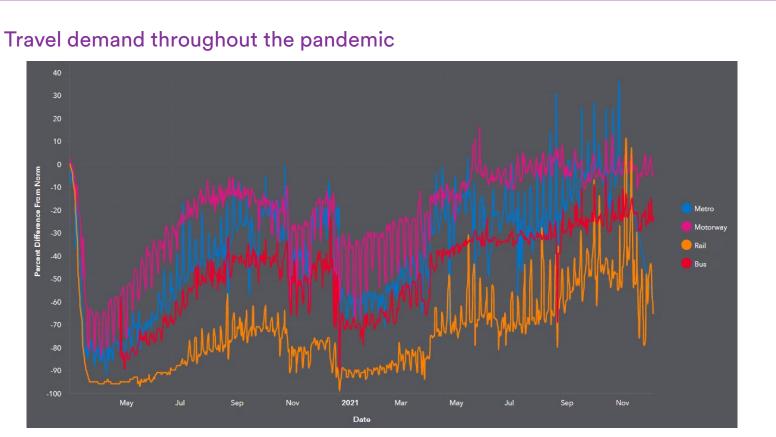
Patterns of demand – why, when, how and where people travel – are likely to diverge significantly from trends before the pandemic. The shift to remote working and the increased role of e-commerce has been accelerated. The roles that big city and town centres and our local neighbourhoods play in our lives could well change because of this. The effect of these changes is likely to be more complex than a simple reduction in the amount of travel; we are likely to see that where travel for some reasons and between particular places may reduce, other kinds of travel demand may increase.

Public transport faces serious challenges ahead. As with many businesses, demand for services dropped during the pandemic. People have been specifically advised to avoid using public transport during the pandemic where possible to manage the spread of the virus. Maintaining service levels required greater public subsidy because there have been fewer fares collected.

There is a concern that as people have adopted new behaviours to avoid public transport where they can, these behaviours may persist after the pandemic is over. There are already signs that this will be the case; as lockdowns have relaxed, public transport has not recovered to the extent of car travel.

We are experiencing a "car-led recovery" something that the public, and local and national government has agreed should be avoided. Furthermore, much of the fare paying demand for public transport comes from regular commuting to and from busy centres. Persistence of remote working is likely to reduce demand for these services.

It is difficult to predict the long-term behavioural consequences of the pandemic, however, they will be influenced by public policies. There is a desire to "build back better" but doing so will require a conscious effort to do things differently.



Travel restrictions and social distancing have caused reductions in travel across all modes. Car use has consistently recovered more than public transport when restrictions have been lifted. Rail demand has remained particularly low.

If public transport is to play an important role to avoid a car-led recovery in the early stages of our plan then something will need to prevent services reducing.

Without wider policies to substantially increase recovery of demand for public transport, maintaining and growing public transport will require greater public subsidy than has currently been provided by Government and we will continue to make the case for this.

Recovery of demand for public transport will include changes to why, when, how and where people use public transport compared to it's use before the pandemic.

A plan that makes an impact

Meeting the aims of this LTP doesn't just require an improvement to the options people have available to them to access what they need. It also relies on people using the options available to them differently, it requires people to change their behaviour.

It is a popular belief that before people can change their behaviour, they must have viable alternatives available to them. But in reality, things aren't so clear cut. For example, for cycling on local streets to become a safer option that people feel is viable, we would need people to change their behaviour so that those streets have less traffic. Also, if people change their behaviour so there is greater use of bus services, this can provide increased farebox revenues that operators can invest in more frequent services making use of the bus more viable. Behaviour change is often needed to make alternatives more viable.

Whilst behaviour change ultimately depends on individual choices, it is unfair and unrealistic to deflect all the responsibility for behaviour change onto individuals. A person might have a choice to cycle or drive, but they can't choose as an individual to reduce the traffic that puts them off cycling. A person might have a choice to take the bus or drive, but they can't choose as an individual for more people in their neighbourhood to take the bus so their fares can support more frequent services. That is why the way we govern the transport system is critical for behaviour change

Our current approach is focussed on improving alternatives to the car and informing travellers so they understand the benefits of using them. Continuing to invest in the alternatives is important and we will

continue to do this, but this alone won't be sufficient to generate the kinds of behaviour change needed to meet our aims.

We know from reviewing the impact of measures that have previously been progressed and modelling different future policy scenarios that the policies and programmes we have in place now won't deliver the scale and pace of change that we need to meet our aims. Furthermore, this would not change even if we had significantly higher levels of funding to deliver more investment in public transport and cycling infrastructure. We would not meet our WM2041 target for carbon reduction or even the UK 2050 climate change emissions targets, and we would continue to make marginal progress against the other issues raised in our Motives for Change.

There are two key limitations with only trying to improve alternatives without managing demand:

- Often measures to improve the alternatives require us to manage demand, for example when we need to reallocate space from general traffic or selectively restrict access to particular places to support public transport, walking and/or cycling. Avoiding these measures reduces the extent to which our efforts can improve the alternatives.
- There is a limit to how much mobility, comfort, and convenience these alternatives can offer in contrast to the mobility, comfort, and convenience the car can provide today. This means that even if we use every feasible option to improve the current alternatives to the car, they will still not be as attractive as car use is today.

Both of these key challenges mean that the current approach limits the extent to which we can provide better alternatives, and the extent to which behaviour change is likely to happen.

To achieve our aims and the vision – to change behaviours without compromising what people can access – simultaneous measures would be required to:

- Enable people to travel by better alternatives by investing in measures that support **better access** to what people need via these alternatives; and
- Manage demand by discouraging the behaviours we want to do less of using physical measures (such as allocating less space to particular vehicles), and regulatory measures (such as increasing the price of travel by particular means or restricting access to particular roads).



Enabling and Driving Choices – The Importance of Demand Management and Public Investment

To achieve the aims of the LTP, both demand management measures and public investment in the transport network			Increasing policies to manage demand			
will be vital. Demand management is critical for changing behaviours and shifting consumer spending on transport. Public			Business as usual	Limited to local measures	Region/nationwide measures	
investment in networks and services is critical for ensuring travel by alternative modes is safe and reliable. Implementing both demand management and public investment together is critical for improving the coverage, affordability and frequency of revenue dependent transport services such as public transport and car clubs.		is safe and reliable. Implementing and public investment together is overage, affordability and frequency	Measures to manage demand are largely avoided. This limits the measures that can be progressed to improve walking, wheeling and riding which require reallocation of space.	Measures such as: low traffic neighbourhoods; local speed restrictions; parking management; road space reallocation to riding, walking and wheeling; and access restrictions and/or road user charges to centres are implemented.	Measures such as: national pavement parking ban, national road user pricing, increased fuel and vehicle tax, and more stringent regulation to limit the use of higher impact personal vehicles (e.g. SUVs)	
Increasing policies to invest and enable walking, wheeling and riding	Focus on public transport	Measures such as Sprint and wider bus priority schemes (bus lanes and gates); light rail delivery; heavy rail capacity improvement and station delivery (inc. HS2); subsidy for conventional and demand responsive bus services; and multi-modal fares and ticketing	More of the Same – access by non-car modes does not improve whilst overall car mileage increases across the region. Public transport reliability improvement is limited, and coverage and frequency remains unchanged.	Reliable and safe – local public transport (particularly buses) become more reliable and streets are safer to walk and wheel. Mode shift occurs for trips to centres (but these are a	Sustainable but disconnected – demand managemen has a significant impact, reducing car use everywhere. Public transport coverage and frequency improves, and land uses become less car oriented. People's lives become focused on where they can cycle to and travel to via public transport (they travel to fewer places). Particular communities in car-oriented urban environments become more isolated and under economic pressure as they struggle to maintain mobility through car ownership.	
	Broader focus to unlock micromobility and shared mobility services	Measures such as regulating to permit greater use of micromobility (inc. privately owned vehicles); car clubs, bike and scooter hire; and segregated and priority cycleways.	More choice for those without – whilst people by and large continue to drive by car, the opportunities for those who cannot drive steps up as they are able to access the places that public transport cannot be sustained.	minority of trips) and public transport services to centres become more frequent.	Sustainable and connected – demand management has a significant impact, reducing car use everywhere Public transport coverage and frequency improves, shared mobility service coverage improves, and land uses become less car oriented. However, the greater ability to wheel and access shared services better maintains the reach of people's mobility helping to connect communities across the region.	
Limited Pr	ogress	Partial Progress Sign	ificant Progress			
			Achieving the Aims of the L	P		

A dynamic plan in the hands of communities

There is widespread awareness and support of the need to manage demand, but measures to manage demand are often divisive.

decarbonise and achieve their aim for half of all trips in urban areas to be made by active travel.

Government has acknowledged the need to manage demand in order to change behaviours to deliver its aims in its Transport Decarbonisation Plan, Bus Back Better and Gear Change strategies. It expects local authorities to explore and progress measures such as congestion charging, parking management, Low Traffic Neighbourhoods and reallocating space. Government may be less supportive of delivery of the measures within our LTP where our programmes do not include measures to manage demand.

Government has also acknowledged that there is a case to consider national road pricing as a possible measure to address the reduction in fuel duty as the use of fossil fuels in vehicles is phased out. Such a measure would have significant potential to support behaviour change across the whole of the country.


Government has not yet committed to manage demand through policy levers that are applied across the whole country, but it is likely that these will be required to deliver against national commitments to

Carrots

1 in 2 think better alternatives to driving need to exist first

We will promote measures to manage demand through the deployment of this LTP alongside and as part of wider measures. Commitment to deliver such measures has to be conditional on public support. As we develop Area Strategies with our local authority partners, the plans for different places will need to account for support for measures to manage demand. This will require us to engage with the public to help them make informed choices over how the transport system is governed in their local area.

We can make progress where there is support to manage demand locally to deliver local benefits for communities such as guieter, safer streets and more reliable public transport. However, more significant behavioural changes that will generate widespread uplift in the demands for the alternatives to the car will depend on national action to manage demand. Our plan will also therefore need to remain dynamic to account for future national policy.



Sticks

1 in 2 think restrictions to driving need to be applied first

Our LTP will be dynamic allowing us to make different choices over time and in different places according to: • Local public appetite to manage demand If any added financial expenses of making a • National transport policies and guidance car journey far outweigh the cost of making a journey by a workkable alternative method, I • Monitoring and evaluation of local transport policy delivery and impacts; and would chose the alternative option, even if the journey took longer. • Monitoring of external drivers of travel behaviours. 45-65, Birmingham, 1 car in household, Driver

It's not about making the car onsolete and making that a poorer item, but more of making public transport the better alternative as it offers way more personalised and more luxury items for the price we pay then owning a car.

16-24, Dudley, 2 cars in household, No licence

Source: Engagement with our Market Research Online Community made up of a diverse selection of real, everyday people from across our region

Government's expectations

"Local authorities will have the power and ambition to make bold decisions to influence how people travel and take local action to make the best use of space to enable active travel, transform local public transport operations, ensure recharging and refuelling infrastructure meets local needs, consider appropriate parking or congestion management policies, initiate demand responsive travel, as well as promoting and supporting positive behaviour change through communications and education"

"We will drive decarbonisation and transport improvements at a local level by making quantifiable carbon reductions a fundamental part of local transport planning and funding"

Reimagining transport in the West Midlands - WMLTP5 DRAFT Core Strategy 29

A plan that ensures a just transition

Equity is at the heart of our motives for change. If we achieve our aims, the harmful impacts of transport and places will be reduced, people who have no or limited access to a car today will be better able to participate in society and our economy, and a better legacy will be secured for future generations. There are many better ways of being more mobile and having better access without the harmful effects we experience today. There will be something that can work for everyone and everywhere. This is what our vision for transport is about, helping people access what they need without needing a driving licence and having to own an expensive vehicle.

However, even if our end goal is a fairer West Midlands, the process of change can have its own inequities. Sometimes communities that might stand to receive the greatest benefits can also face the biggest barriers in adapting.

Pace of change is something that needs to be balanced. If we try to progress change at a very gradual rate we continue to suffer with the problems we're trying to fix and the world around us might move on faster than we ourselves are trying to change it. There is a risk that we could move further from our goals rather than closer. But if change is progressed too fast then people and businesses will face difficulties in trying to adapt.

Change is not an easy process and we often fear it. However, our ability to adapt is often greater than we give ourselves credit for. The pandemic has shown this clearly; for the right cause and with willpower, we changed our social rules and everyone has found creative ways to carry on living their lives and doing business. The struggle of the pandemic has been unquestionable, but we showed great capacity to adapt in the face of adversity. Nonetheless, the pandemic has also reminded us that some people face greater barriers to adapt than others.

We won't allow fear of change and the challenges of transitioning to paralyse us, but we will ensure a just transition by:

- Distributing the burden of change so those who face lesser barriers and who's behaviours have the greatest inequitable impacts make bigger changes;
- Targeting support towards those facing the greatest barriers with least capacity to overcome them themselves to help them adapt as we transition;
- Setting a pace of change that gives us the momentum we need but at a pace that enables people to adapt; and
- Adopting an innovative spirit to find new ways of accessing what we need that might better help particular groups and places overcome their barriers.

Our adaptability

Many of us can think of times where we've been intimidated by change ahead but have been able to reflect that "it wasn't so bad" on the other side. There are three key factors that can help us understand why we are often surprised by how well we adapt to a new set of circumstances even when we worry about change.

Practice makes perfect

People, organizations and whole industries learn to adapt to new ways of working following a surprisingly predictable pattern.

Individuals and organisations focused on the short-term are likely often to be unwilling to switch to "better" ways of working because the initial costs of switching will appear daunting even though they can decrease rapidly with practice

Better the devil you know

People and organisations tend to prefer the current status quo and are sceptical of deviating from it. But when circumstances change they tend to adapt quickly and adopt a new status quo. What's more, people then quickly become sceptical of deviating from the new status quo.

There are many reasons why this is the case but a simple way of thinking about it is that people invest in whatever circumstances they find themselves. Even if circumstances are not perfect, people spend time and energy in getting the most out of them and become familiar with them.

Social rules can change

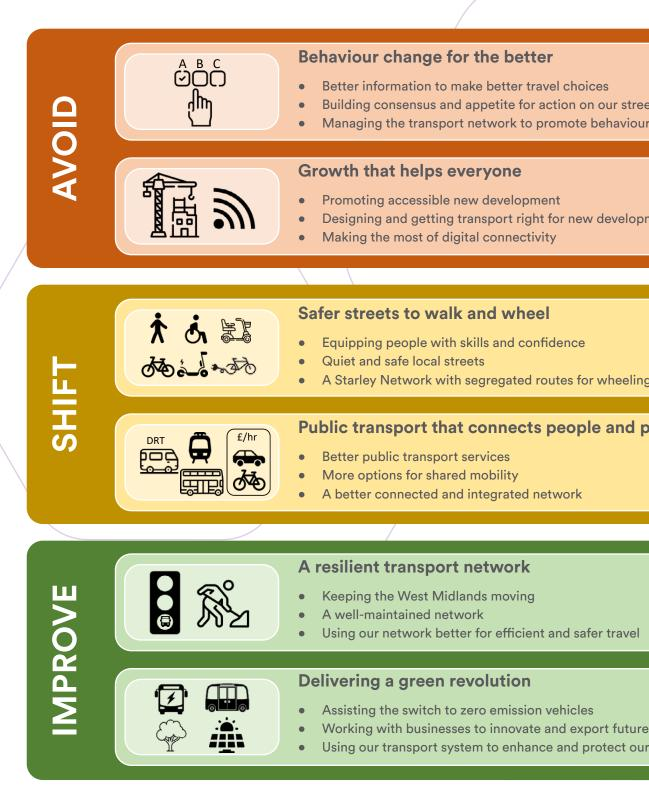
Social rules, what is considered normal and appropriate, have a very powerful influence over people's behaviour. There can be a very important rationale behind these rules but sometimes the original rationale for a rule we all follow becomes irrelevant/redundant. Changing these rules can help us overcome our challenges but can often feel uncomfortable.



6 big moves

The benefits we are targeting from a better transport system will be achieved by focusing on six 'Big Moves' which relate to the **avoid**, **shift**, **improve** framework. Making progress against these will require a sustained effort over 20 years or more.

An overview of each of the 6 Big Moves is presented on the following pages, Alongside the 4 Area Strategies, the LTP will be supported by 6 detailed strategies for the 6 Big Moves.



eets	
ur change	
pments	
	/
ng	
places	
l	
re mobility solutions	
ur environment	


Behaviour change for the better

Behaviour change is at the heart of this strategy - it is essential to help us deliver against our carbon reduction targets but also to help make progress against our wider motives for change. All of the interventions set out in this strategy are aimed at improving our transport network and ultimately supporting behaviour change. There is a clear need for us all to think about our travel behaviours - we are all part of the problem and we all need to play a part in the solution.

Simply increasing highway capacity is not sustainable or physically practical. The impact of technology is ultimately limited and wider behaviour change will be required to ensure that transport emissions are reduced faster.

Beyond the infrastructure measures planned, there is considerable communications work needed to build and grow public awareness around the impacts of behaviours and choices and to help them make more appropriate choices.

We know that many people now agree that there is a need for more restrictive measures to help solve some of the transport challenges. Our local authorities hold the powers around traffic management, parking and planning and we will work with them to identify how and where further measures could be introduced to help deliver behaviour change across the region.



Meet Marcus, he is 65 and lives in Hampton in Arden, Solihull. At the weekend, Marcus visits his family who live in a low traffic neighbourhood in Birmingham. Whilst he can't park outside their house, it does mean that their street is safe to play in and his grandchildren are playing in a local pocket park when he arrives.



Better information to make better travel choices

Information is critical for helping people make the right decisions. We have already made significant progress in communicating transport information to the people who live and work in and visit the region. We have established recognisable brands across transport modes and services in the region. To drive public awareness of travel behaviours and choices we will further develop the TfWM brand as a key source of trusted, reliable information for transport information and journey planning.

We will broaden our communication and engagement to build on traditional information on public transport options and disruption and start to promote the role of shared mobility options, switching to zero emission vehicles, improving driver behaviour, promoting alternatives to travel and accessing services and mobility options differently.

Our customer information will be more targeted and impactful and we will use tools such as our traveller segmentation research, the West Midlands online transport engagement community engagement and further research to help us develop stronger, more effective campaigns. We will continue to build on the success of our Travel Demand Management programme to help more businesses better plan their use of our transport networks.

Managing the transport network to promote behaviour change

To deliver behaviour change at the scale and pace required we will promote a range of interventions and measures that influence the cost and convenience of different forms of transport to manage demand, which could include physical, regulatory and pricing mechanisms (the latter which can provide income to support transport investment and be tailored to encourage use of cleaner vehicles).

We will need to deliver bold roadspace allocation, such as segregated cycling routes and bus priority, and consider how to prioritise and balance the competing needs of modes within our highway network. Parking management and charges are also a key lever, including tools such as Workplace Parking Levies. Planning policy also provides a mechanism through which to manage the supply of parking and TfWM will work with local authorities to ensure that appropriate local planning policies are in place. Finally, we will work closely with Midlands Connect and the National Infrastructure Commission to explore the case for a national Road User Charging (RUC) scheme and promote Government action to progress this. This would help with driving behaviour change in a more holistic way across the UK and help address the loss of fuel tax as fossil fuels are phased out.

Building consensus and appetite for action on our streets

Engagement with the public and stakeholders is an essential part of the design and delivery of a new transport strategy. Activities cover everything from surveys tracking the performance of the transport system, to gathering feedback on new transport policy and strategy or commenting on major infrastructure proposals such as Sprint.

We have surveyed over 12,000 residents over five phases of engagement relating to travel behaviours during and after the pandemic. Separately, our quarterly Travel Trends and Behaviours Tracking Survey (TTABS) monitors travel patterns amongst local residents and their opinions on different modes of travel. We also engaged on our 'Reimagining Transport in the West Midlands' Green Paper, holding in depth discussion on key issues with our online community.

We will continue to develop our use of online communities and citizen assembly style forums to help us communicate, engage and build consensus on the most challenging issues and the measures that might need to be introduced. Engagement with the public will be critical for developing area strategies.

Behaviour change for the better – policy showcases

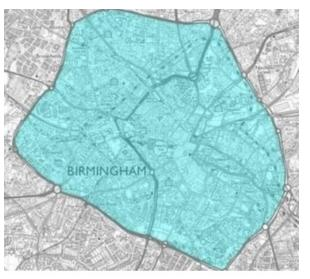
Controlled Parking Zones

Controlled Parking Zones (CPZ) are introduced as a means of managing on-street and off-street car parking, in order to safeguard the access needs of local residents, businesses and their visitors. By managing car parking effectively, additional streetspace can be freed up for pedestrians and cyclists to create a more pleasant environment.

Birmingham City Council has already introduced CPZs across the entirety of Birmingham City Centre, which encompasses every street within the A4540 Ring Road. This area has already seen significant transformation with the Clean Air Zone (CAZ) introduced. Nevertheless daily trips are forecast to increase by nearly 150,000 in the next 15 years.

In response, Birmingham City Council has removed all no-fee on-street parking within the entire zone and will not be issuing any further Resident or Business Permits in certain city centre quarters. Charging regimes have also been adapted to support short and medium stay uses, whilst discouraging long-stay and commuter parking. Replacement or new offstreet parking will not be supported unless there is a clear gap in provision; existing facilities will be linked to the city's traffic management system to provide real-time parking information and assist with wider network management.

Birmingham's Controlled Parking Zone



© Crown Copyright and database rights 2018 Ordnance Survey 100021326

The Council is also looking to expand CPZs beyond the A4540 Ring Road into adjacent residential areas, to tackle displaced commuter parking which is becoming increasingly apparent since the introduction of the CAZ, as well as exploring the business case for a Workplace Parking Levy. This is a car parking management scheme which charges employers who provide workplace parking, to tackle issues such as peak time congestion, incentivise employers to manage work-based travel, as well as funding major transport schemes. Nottingham City Council have already successfully introduced this scheme, which has provided funding for tram extensions, redevelopment of the city's station as well as improving Linkbus services to areas where rail and West Midlands Metro are not currently available.

Mobility Credits

Cost is often a significant barrier to people changing their travel behaviour, therefore Mobility Credits can offer an effective solution to overcome this.

The scheme is put in place to provide a financial incentive for people to scrap older, more polluting vehicles and get them using alternative forms of transport. In a national first, Coventry City Council launched a scheme in March 2021 where 74 residents received £3000 worth of credits for scrapping their personal vehicles. This was loaded onto a pre-paid card which could be used on public transport and other mobility services, included shared e-scooters, taxis, car clubs and car hire.

The scheme was put in place as part of a Department for Transport funded programme, where £22m was invested to trial new technologies that could support people to shift away from private car ownership and adopt more sustainable travel behaviours.

42% of participants gave up private car use altogether, by scrapping their only household vehicle. The majority of participants were aged 35-64 years old, although a fifth of respondents were aged over 65 years old.

Schools Restart Campaign

By developing an understanding of school travel patterns across the region, pinch points were identified to manage demand. TfWM and local authorities came together in regional workshops to work through the challenge. A strategy for managing the demand was developed with a focus on communications and engagement. Schools in 'watch spot' areas benefited from free travel planning and implemented active travel measures. Imperative in the solution was the partnership work that saw TfWM strengthen local transport, schools transport and and provision for those with Special Educational Needs and Disabilities (SEND). The public transport network was strengthened to accommodate social distancing and bus boarding figures were monitored daily.



TfWM worked with its local authority partners to support students to return to school at the start of September 2020, following pandemic closures. The team identified that 100,000 students would need to return safely to 1,500 sites.



A toolkit with a range of communications materials was developed for the 1,500 schools. In March 2021 the campaign was refreshed with an updated toolkit, face-covering campaign, walking bubble maps and social media campaign with strong emphasis on active travel.

As a result, TfWM has been able to successfully manage operational issues and maintain functional capacity on local transport networks since September 2020.

Growth that helps everyone

Creating good, sustainable access to opportunities is critical to help us deliver inclusive growth; and to be successful, transport strategy needs to be supported by complementary land use policy. We need to build the right things in the right places with new developments planned and delivered in a way which supports progress against the LTP's objectives.

90% of the built environment will substantially be the same at the end of the plan period. Therefore, whilst better land use planning and delivery will not fix the legacy challenge of over 50 years of planning geared around the car, it is critical to help us avoid perpetuating the problem.

Significant amounts of new housing and employment development is required in the metropolitan area and surrounding areas to accommodate the forecast population growth. Even with the new infrastructure associated with new developments, this growth will have implications for the wider transport network. In particular a key challenge will be mitigating the cumulative impacts of new development. Left unaddressed, the positive impact of regeneration and growth in the region is likely to be undermined or wiped out by unfettered traffic growth.

We must continue to improve how new development is planned, designed and delivered (in a coordinated way alongside wider transport policy) to help minimise transport impacts and maximise the attractiveness and success of sustainable modes.

This LTP promotes an approach which favours the use of brownfield land and supports higher density land uses with no or limited parking close to transport corridors and hubs. In turn this can help to deliver improved urban environments and crucially protect and reenergise our local centres.

We will need to be creative in how we provide more space for innovative solutions such as mobility hubs, car club facilities and ultra-rapid charging and residential on-street charging infrastructure.

Alongside better land use planning there is a need to consider the opportunities for digital connectivity to address some of the accessibility challenges which cannot be easily addressed by better transport. There has been a significant shift in demand towards home digital access and connectivity in recent years. Improving digital connectivity and addressing digital inclusion are key to supporting the communities and businesses of the West Midlands and their ability to work, upskill and learn from home whilst supporting reduced travel for work and other activities. In 2021 WMCA and its partners published the West Midlands Digital Roadmap taking an evidence-based approach to digital connectivity. The roadmap recognises the potential of digital technology to transform the regional economy and build economic resilience.





Meet... the Thompsons. In 2030, the Thompson family have moved to Arden Cross, a new neighbourhood with car free gateways. Peter and Sarah, can confidently let daughter Annabel cycle to school along low traffic local streets and the segregated blue cycle way that runs through the heart of the development. Sarah works a couple of days a week in London, and when she does, she travels part of the way with Annabel by e-scooter whilst on her way to the nearby HS2 Interchange Station, where it takes just 38 minutes to get to London. The family have local shops and places to eat and drink that they can walk to, they can use the nearby West Midlands Metro or Sprint services to go further afield in the urban area, and they can make use of the Arden Cross car club when they visit grandparents in Studley.

Promoting accessible new development

TfWM and WMCA will continue to support and promote a brownfield land first policy. It is acknowledged that there are challenges around the amount of development required and the ability for this to be met from brownfield land. However, if the region is to meet its net-zero targets for carbon reduction we will need to increase the use of sustainable modes for necessary travel with moves to focus development around high frequency public transport corridors and public transport interchanges. As such, the planning process is an important part of encouraging behaviour change and to help reduce the impacts of transport on communities and the environment.

Designing and getting transport right for new developments

Active, innovative and sustainable travel should be key elements considered in all new developments; minimising the impacts caused by single occupancy car usage. We need to encourage well-designed new developments which support mixed and sustainable communities with high levels of public transport usage as well as cycling and walking. We also seek to ensure that the cost of public transport, along with poor accessibility and availability are not prohibiting factors which prevents people moving into the region.

We will publish guidance to support developers, local planning authorities and local communities with information to assist developers in implementing transport infrastructure and services. The guidance will set out what measures TfWM has available to support developers in designing and implementing sustainable travel measures, together with how they can work with TfWM and local authorities to ensure the transport network is able to provide the support needed for developments to flourish and meet the wider needs of the West Midlands.

Making the most of digital connectivity

Digital connectivity presents a huge opportunity for improving access, however, there is also a risk that as society shifts more towards online systems, an inequality gap defined by digital skills and capability will widen, with some households becoming more excluded and isolated. To support the objectives of the LTP it will be important to develop and deliver high speed, reliable broadband and 5G connectivity to all communities and businesses within the West Midlands. Delivering enhanced digital infrastructure will help to reduce digital poverty and create a series of connected communities across the region that have equitable access to digital connectivity. We will work across the WMCA to better integrate digital accessibility, improving everyone's access to opportunities, particularly those in poverty.

Growth that helps everyone – policy showcases

Eastern Green, Coventry



Eastern Green in Coventry is a 435 acre, residential led mixed use urban extension, with a range of developers and local companies involved including Coventry City Council and Homes England.

The site will deliver significant housing numbers and associated employment, retail and community uses including 2250 new homes, 15ha employment land, a new major district centre, and primary schools. It will be served by extensive green infrastructure and public open space as well as good bus services and cycleways. A car club is also being explored together with our West Midlands Cycle Hire service to ensure active travel within and beyond the site. Mobility credits will also provided to families moving in, to help reduce car usage at the site and Very Light Rail is also being considered as part of the wider design of the site.

Icknield Port Loop

This development sees a multi-million-pound investment programme to drive forward new housing in central Birmingham.

Port Loop, when completed will see 43 acres of derelict industrial land transformed into a new 1,150-home waterside district featuring two, three and four-bedroom houses, apartments, public and communal green spaces, as well as excellent walking and cycling links throughout the development and beyond including along the Old Main Line Canal.

The Port Loop investment is the latest from the WMCA's devolved housing and regeneration programme – providing new homes, jobs and commercial floorspace while supporting the region's economic recovery and ambitions to be a net-zero carbon region over the next 20 years.

This site is also helping protect the Green Belt while creating new jobs and communities on brownfield land, with active travel and excellent transport links at the heart of the development.



Safer streets to walk and wheel

We want to deliver a step change in the way people travel, to encourage a greater proportion of trips to be made by walking and wheeling. This is because active modes and micromobility provide significant benefits to people and their local streets and communities and are the most sustainable forms of transport.

Increasing the uptake of active modes and micromobility will have a positive impact on people's physical health and mental wellbeing. Additionally, by making walking and wheeling more attractive, we seek to encourage the 'shift' away from traditional car trips. This can bring wider benefits such as a reduction in carbon emissions and improvements in local air quality, noise, safety and the local environment. Enabling people to walk and wheel will also improve people's accessibility. Active modes and micromobility are more affordable and therefore more accessible for a range of social groups. The roll out of micromobility such as e-scooters and e-bikes will enable greater distances to be travelled, where previously the car would have been first choice. Also, micromobility will improve access for a wider range of potential users, including by older or less fit users that may have been put off by conventional active modes.

Making streets safer to walk and wheel will help us support Government's target for half of all journeys in towns and cities to be walked or cycled by 2030, however, achieving this would also require other measures across our wider Big Moves, including demand management.

There is a role for e-cargo bikes and other modes of micromobility modes to help address the freight pressures we are seeing from the rise in online deliveries. E-cargo bikes are an affordable and sustainable method for making deliveries of locally produced and sold goods, or for making last mile deliveries from freight consolidation hubs located within towns and neighbourhood centres.



Meet.. The Patel family, they live in Aston, on the outskirts of Birmingham. At the weekend, The Patel family regularly go into the city to visit museums, shops, healthy fast food outlets etc and they use the nearby segregated cycle routes to get there. The streets are considered safe, clean and quiet with most cars now avoiding the city centre. The Patel's now consider their neighbourhood to have a positive impact on their children's physical and mental wellbeing.



Equipping people with skills and confidence

We will work with local authorities to provide a package of measures to support behaviour change. This will include accessible, reliable information on available routes, as well as incentives and rewards for reaching certain levels of walking and cycling activity. Schools and businesses will be encouraged to promote active travel by providing training to equip people with the skills to make these changes. To support the uptake of active and micromobility modes, we will promote the provision of supporting facilities to make these options more attractive. This will include secure parking facilities, storage, changing facilities and charging facilities.

Quiet and safe local streets


To promote the uptake of active modes and micromobility, we will make local streets more attractive by making them clean, quiet and safe. We will continue to invest and focus on road safety with a view to meeting an ambitious target of reducing the number of people killed or seriously injured on our roads by 50% by 2030 in line with the Towards Zero Foundation's vision. Potential measures to be delivered as part of Low Traffic Neighbourhoods could include introducing filtered permeability, reducing speeds, and managing on-street parking on residential streets and local centres. We will also identify and address key severance issues within and between neighbourhoods.

A Starley Network with segregated routes for wheeling

We will ensure the delivery of our Starley Network. It is a network of cycling and walking routes that covers 500 miles of connected routes in the West Midlands. We will deliver a package of measures to provide cycle routes and towpaths, new pop-up cycle lanes, walking routes and walking zones in towns and cities. This will result in a high-quality network of walking and cycling corridors and public realm improvements in strategic centres, designed to Government standards.

Safer streets to walk and wheel – policy showcases

Low Traffic Neighbourhoods



Low Traffic Neighbourhoods (LTN's) are schemes which are designed in a way to limit the access of vehicular traffic to a street or collection of streets, in order to make them safer, easier and more appealing for cycling and walking.

Within the West Midlands, Birmingham City Council has trialled a number of LTN schemes across Kings Heath, Moseley, Bournville and Lozells as part of their Places for People initiative. Through use of the council's online engagement platform, residents, businesses and travellers in the area have been able to put forward their opinion on how each of these schemes is having an impact on the area. These are currently being reviewed.

Reactions to LTNs in Birmingham and across the UK has been mixed and sometimes divisive. In Walthamstow they have proved popular and have had a number of benefits such as reduced private car ownership and dependency and an increase in active travel.

Micromobility

Micromobility is a broad term used to describe personal light electrically powered vehicles that can be used for urban transport. E-scooters and e-bikes are generally well-known and understood to fall under this label, but there are other kinds of vehicles that offer different opportunities for different groups depending on their needs, helping to promote a more inclusive West Midlands in the future.

Micromobility provides more sustainable and affordable options for travel.


In the West Midlands we are currently trialling e-scooters in collaboration with VOI as this particular mode is growing in popularity across the region.

In Birmingham, 38% of VOI users would have otherwise travelled by car or taxi and 38% of users are now able to places they previously couldn't.

Although it is not yet legal to ride privately owned e-scooters, the government is currently reviewing legislation and it is possible that these kinds of vehicles will become more universally accepted in the UK in future.

We will continue to explore ways to introduce

more accessible types of micromobility as new technology enters the market and we will work to develop a roadmap to allow for the early adoption of these modes. We will continue to work with industry and governance to ensure that introduction of micromobility modes will represent a safe and sustainable way to travel.



Public transport that connects people and places

A safe, convenient, affordable and accessible public transport system is essential for enabling people to travel beyond their local neighbourhood without a car.

The West Midlands is at the heart of the UK's rail network and has its own network of services providing connections with the wider region and beyond. Our West Midlands Metro network is steadily expanding along with planned Sprint (bus rapid transit) and Very Light Rail services. Before the COVID-19 pandemic the West Midlands had the largest commercial bus network in England (outside of London). Our Ring and Ride service is also a lifeline for citizens who need extra help moving around the West Midlands.

As well as public transport services, shared mobility services have begun to expand helping people access vehicles without needing to use or even own a personal vehicle – for example, helping them access a car for a few hours from a car club in their local neighbourhood or perhaps hiring an e-scooter or bike to get from the train station to the other side of town.

Through a combination of walking and wheeling and public transport connected by seamless interchange, everyone will be able to explore the places across our region

Public transport plays a critical role in many peoples' lives today - particularly for the 1 in 4 households without a car. But in the future, public transport will need to play an even greater role in moving more people around the region and the country.

Because of the pace at which wide scale improvements to bus services can be made in comparison to rail and West Midlands Metro, rapid and early behaviour change in the LTP period will need to be supported by an increased role for and improvement of bus services. Our Bus Service Improvement Plan (BSIP) sets out a programme of bus investment to achieve this.





Meet... Anita she is 35 and lives in Bliston on the outskirts of Wolverhampton. At the weekend, Anita needs to take her two children to their grandparents so that they can stay over half term as she needs to work. Anita catches the tram to Birmingham where she puts them on the train to London on the new HS2 line. On her TfWM app she is able to create profiles for both her children. She only needs to buy one ticket for their whole journey and will be able to track their journey so she can check their journey and relax. Anita can use any device or card to pay and can relax safe in the knowledge at the end of the day no matter what combination of modes she has used she will never pay more than the lowest fare possible.

Better public transport services

We will invest in highway and rail infrastructure so as to enable public transport operators to provide more frequent, quicker and reliable services where demand can sustain those services. This will include providing greater priority on highways to buses, extending our West Midlands Metro, and improving rail capacity and delivering new stations in the West Midlands.

We will also prioritise revenue funding available to us to subsidise the most socially necessary public transport services where these services cannot be sustained by commercial demand. This will include providing subsidy for tendered bus services as well as exploring the opportunity to provide coverage using Demand Responsive Transport where high quality conventional bus services are not viable, and commissioning services such as Ring and Ride to support people who find it difficult or impossible to use conventional public transport.

More options for shared mobility

We will work with providers of shared mobility services such as car clubs, e-scooter and bike share schemes to provide infrastructure to support their operation where consumer demand can sustain them. These services will be particularly important as last mile solutions to travel where other options are not viable.

A better connected and integrated network

A public transport network can offer more to people than the sum of its component parts where services are better planned and people do not face penalties for moving between services and operators. We will seek to improve integration of public transport by investing in better interchange facilities, continuing to evolve our Swift multi-modal best value ticketing offer, and exploring how governance changes could enable TfWM to better influence service planning and network design.

With a more proactive and assertive role in the design of public transport networks and services TfWM could ensure they integrate, don't duplicate and provide the highest quality most reliable experience possible. In the first instance we will strengthen our relationship with bus operators through the Enhanced Partnership which we are currently developing whilst exploring further the business case for franchising in the longer-term.

We will work with West Midlands Police and Crime Commissioner, transport operators and wider partners to deliver the principles and priorities set out in the Police and Crime Plan to ensure everyone can feel and be safe when using public transport.

Public transport that connects people and places – policy showcases

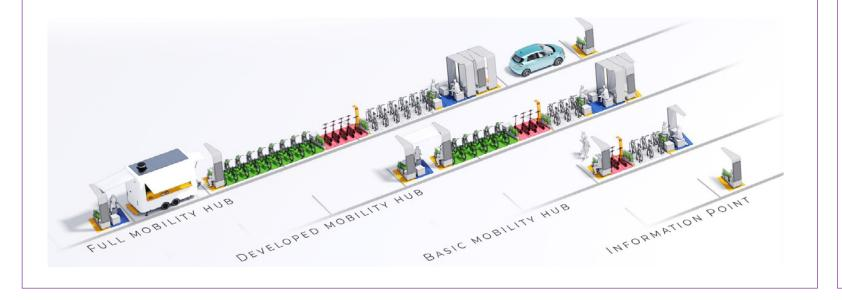
Mobility Hubs

The purpose of mobility hubs is to bring together various transport modes into one place. The aim is to allow universal ticketing across different modes to make multimodal travel more seamless.

It has become feasible in recent years to offer certain types of micromobility – in particular e-scooters and bike hire – as short distance transport options to the public. In the West Midlands we have now introduced bike hire and e-scooter hire, and these are proving to be very popular for commuters and visitors to our strategic centres.

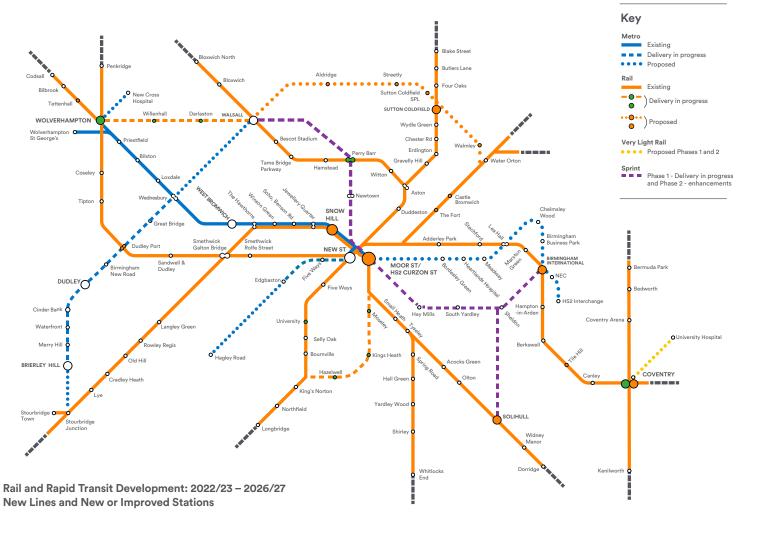
As we expand our charging infrastructure across the region there is also opportunity to bring together electric vehicles and even car share facilities at certain interchanges as part of our effort to encourage people to move away from private car ownership.

This can support those in society who do not own cars by providing last mile solutions to get from train stations and bus stops directly to desired destinations through micromobility and bike share, but also providing options for those in more rural regions through car share facilities. This supports a shift away from private car ownership by increasing convenience for users.



An Integrated Public Transport Network

The West Midlands public transport network will become a more integrated system, based on measures set out in the City Region Sustainable Transport Settlement and the Bus Service Improvement Plan. TfWM is currently considering international best practice to inform development of an integrated public transport network in the West Midlands.



A resilient transport network

Our streets and roads are the most important piece of transport infrastructure we have. Most trips take place on them whether it is by foot, bike, wheeling, micromobility, public transport or by car. Our streets and roads are also places, from local neighbourhood roads to busy high streets, and they play different roles in the lives of people and businesses.

The West Midlands has a Key Route Network (KRN) of 605km of key highways. Whilst consisting of only 7% of the actual roads, the KRN carries 50% of all traffic whilst serving the main demand flows of people, goods and services across the region and provides connections to the national strategic road network. Our KRN serves a range of travel demands and functions across a range of place types with different characteristics.

The local authorities play an invaluable role in developing, managing and operating this network, and on the surrounding local network, working closely with TfWM.

How we design and manage our streets, including the KRN, is important in helping to influence travel behaviours and to create good places.

We need to make our streets work for everyone by making the most efficient use of the network. This means ensuring our streets are in good condition and resilient to future climate change impacts. This will ensure our network is safe and reliable for all users.

We need a network which enables people and businesses to plan and go about their lives with confidence. We will also develop the network in a way that balances competing needs for space and encourages travel behaviours which will deliver our aims.



Meet... Sam, he is 22 and lives in Birmingham city centre. He lives in rented accommodation on a main road and is a junior nurse at Birmingham Children's Hospital. At the weekend, Sam drives to see his girlfriend in Tewkesbury. He uses an app to give him the quickest route and variable message signs along the route to provide travel information about traffic congestion and advise him of the route he should take.



Keeping the West Midlands moving

We will continue to develop the Regional Transport Coordination Centre (RTCC) in partnership with local authorities, National Highways, West Midlands Police and operators to manage the network and incidents/major events. We will coordinate the delivery of the transport investment programme alongside utilities development plans and minimise impact through collaboration. We will coordinate schemes to avoid excessive disruption to our networks and to reduce costs where multiple schemes can be delivered simultaneously nearby (without excessive disruption).

We will invest in technology to help monitor performance and manage traffic and invest in communication and information tools to help us become a trusted source of travel advice and support travel behaviour change. We will build on the success of our Travel Demand Management programmes to encourage residents and businesses to re-mode, re-route, re-time or remove some journeys.

We will continue to invest in road safety to meet an ambitious target of reducing the number of people killed or seriously injured on our roads by 50% by 2030 in line with the Towards Zero vision. We will continue to work with the Strategic Road Safety Partnership to reduce and better manage road incidents. We will work with the local authorities and the West Midlands Police and Crime Commissioner to explore how reform of enforcement responsibilities for moving traffic offences could better support safe and efficient highways.

A well maintained network

We will work with our local authorities to support development and delivery of the region's transport infrastructure asset management strategies and plans, underpinned by robust digital asset management, to prevent the deterioration of main carriageways, structures and the unclassified network. We will seek to "dig once" where possible and seek to future proof schemes to minimise disruption and costs when further schemes are progressed (for example where bus priority schemes may be upgraded to Sprint and/or West Midlands Metro in future). As with network development, we will coordinate our maintenance and renewals with plans of utilities providers to maximise opportunity to minimise disruption.

We will ensure the risks of climate change on transport infrastructure across our region are understood and accounted for in plans to enhance, renew and maintain infrastructure.

Using our network for efficient and safe travel

The development of the West Midlands highway network will influence and be influenced by supporting strategies for active travel, public transport and delivering behaviour change. We will bring forward a series of multi-modal corridors and low traffic neighbourhoods that will deliver targeted road space re-allocation to support active travel and public transport and reduce the dominance of the car in residential areas. We will also address key pinch points which compromise overall public transport reliability or create safety problems. We will strengthen the key bus based rapid transit corridors that are at the heart of our overarching network strategy and focus on key multi-mode interchange points.

Many of the biggest challenges will be on the KRN and we will work with our local authorities to create a framework to help us to monitor its performance and contribution towards the LTP's objectives.

A resilient transport network – policy showcases

LODE LANE ROUTE ENHANCEMENT

Lode Lane is a key corridor providing access to over 20,000 job roles in Solihull Town Centre and at Jaguar Land Rover, as well as wider access to Birmingham Airport, the NEC and the UK Central Hub.

Lode Lane is one of the busiest bus corridors in the region, generating a bus every two minutes during peak periods which carry more people into Solihull Town Centre during mornings than in cars.

A comprehensive route intervention was delivered between Jaguar Land Rover and Solihull Town Centre, including new bus lanes and bus priority at junctions. Critically, the scheme was delivered by maximising existing road space with no loss of service to general traffic.

The scheme opened in October 2016 and has achieved a 45% reduction in bus journey times in the morning peak hour into Solihull Town Centre. Bus patronage increased by 11%, and there is now an enhanced environment for pedestrians and cyclists.

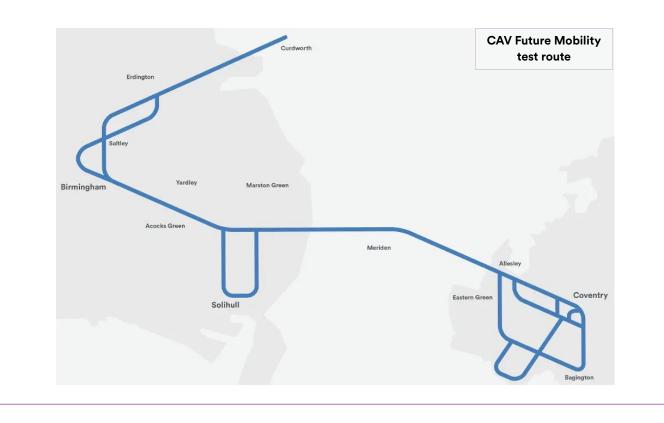


Wireless Infrastructure Project / CAV Infrastructure

To improve the safety and efficiency of our roads we are introducing and installing hundreds of sensors across the network which will be able to facilitate fast communications across the network. Sensors will provide a breadth of useful information which can be used to make smart decisions about traffic management as well as relaying integral information to road users.

By updating the network in this way, we can work closely with our external stakeholders such as emergency services to provide safer roads, faster response times and improved data about the network.

This work is future proofing our region in advance of predicted changes which will be seen to our transport system. As society transitions to connected and autonomous vehicles (CAVs) we need to ensure that our infrastructure is fit for purpose.




Delivering a green revolution

Delivering a green revolution through our LTP means partnership working between the public and private sector to leverage our transport system to enhance our built and natural environment, in a way that stimulates our local industry to produce the products and services that support inclusive growth.

We will aim to decarbonise the West Midland's private and public fleets by moving away from conventional and hybrid fossil fuel vehicles to zero emission alternatives. This will be critical to reducing emissions associated with transport and will also help to improve local air quality and reduce noise pollution. Our automotive industry is well placed to support this aim.

But transport innovation in the West Midlands, goes beyond making cars and we also have wider sector mobility strengths in products such as public transport, connected and autonomous vehicles, 5G, Mobility as a Service and modern infrastructure construction techniques.



Meet Marcus, he is 65 and lives in Hampton in Arden, Solihull. When Marcus visits his family in a low traffic neighbourhood in Birmingham, he parks his car in a nearby mobility hub and so takes advantage of the charging facilities there. Whilst plugging in his car, he reads the notice explaining that all that the electricity is generated from the solar panels on the roof of the mobility hub. Marcus talks with his son later that day about hiring a couple of e-bikes next time he visits to go round the local nature centre.



Assisting the switch to zero emission vehicles

We will work with partners, including local authorities and businesses across the region to ensure that the West Midland's fleet moves to zero emission vehicles (ZEVs) as quickly and efficiently as possible, choosing the most suitable zero emission technologies (including a short-term role for low carbon fuels where zero emission technologies are less feasible within the next decade). We will help local authorities to plan and enable appropriate charging and fuelling infrastructure to be implemented, that is appropriate to the needs and characteristics of different places and avoids street clutter.

The provision and locations of charging stations will be strategically planned including on the key route network and strategic road network for HGVs and LGVs, but also at mobility hubs to provide easy access to other greener modes of transport (e.g. car clubs and e-scooters) and to provide charging for cars where private provision with off-street parking is unavailable. We will also work with our bus operators to support them with the adoption of hydrogen and/or electric buses where appropriate, understanding a particular need for electric vehicle charging en-route where charging in depots is insufficient.

Working with businesses to innovate and export future mobility solutions

We will work with partners, including local authorities and businesses across the region to understand how innovation in the mobility sector can support our aims, and to support the development and trialling of new solutions by providing access to public assets (including our transport infrastructure, organisational expertise, match funding and publicly owned data).

Using our transport system to enhance and protect our environment

We will use transport assets for non-transport functions so as to protect and enhance our built and natural environment.

This will include, but not be limited to, the use of transport land and buildings for sustainable energy generation, enhancing biodiversity and providing green spaces, and sustainable drainage systems (SuDS).

Delivering a green revolution – policy showcases

Green bus shelters

Green bus shelters which can improve air quality, generate their own power and even attract bees are being trialled in Halesowen.

TfWM has worked with the Halesowen Business Improvement District (BID) and Halesowen in Bloom to bring some plant-topped bus shelters to improve the town centre environment.

The shelters are made from recycled materials and their roofs include plants designed to reduce carbon in the environment as well as filters to catch fine particles and improve air quality.

Wild flowers, which attract bees and other pollinators, will grow from the eaves and roof edges and appear during the Spring, turning the bus stops to buzz stops.

Further to this are solar panels which will not only generate power for the display screens, lights but also allow people to charge their mobile phones for free while waiting for the bus.

If the trial proves successful more of the environmentally friendly stops could be installed as TfWM replaces and renews its 5,000 bus shelters across the region – playing a part in helping the region achieve its #wm2041 net-zero carbon targets.



Coventry Electric Bus City

Coventry City Council, Warwickshire County Council, Transport for West Midlands (TfWM) and bus operators are working together to make the bus fleet in Coventry all electric.

This will be the UK's first All Electric Bus City and under the ground-breaking project, every bus in Coventry will be electric powered by 2025, leading to improved air quality, reduced greenhouse gas emissions and lower running costs.

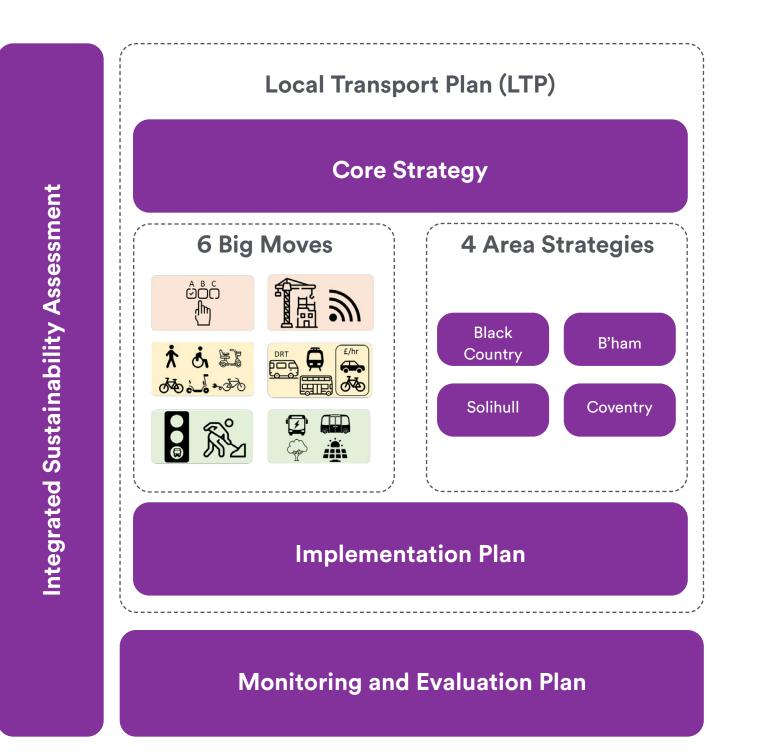
A £50m grant from the Department for Transport (DfT) will fund 297 all-electric buses and is supported by a further £78m of investment from local bus operator into depot charging facilities and associated power upgrades.



Implementation



LTP Development



The West Midlands LTP will include a number of ensure that LTP development and delivery is meeting component documents. the LTP objectives and broader duties relating to equalities and sustainability. This **Core Strategy** primarily sets out the overarching aims, vision, approach, and framework for action for Excepting the Core Strategy, the LTP will be a living transport in the region until the end of 2041. document and will be updated and amended with new policies and implementation proposals periodically. More detailed policies and implementation proposals will be identified aligned to the core strategy. These Updates to the LTP will be agreed through discussions will be set out in 6 strategies relating to our 6 Big with the WMCA's Strategic Transport Board, **Moves** – focussed on regionwide principles and comprised of transport portfolio holders of the seven proposals for each Big Move – and 4 Area Strategies metropolitan borough authorities. Where these are

- focussed on the planning of measures across our neighbourhoods, centres and corridors. The Big Moves and Area Strategies will be developed in tandem. The Area Strategies will be particularly important for resolving how measures across the 6 Big Moves will be delivered alongside each other in particular places, and for accounting for the land use and development proposals within Local Development Plans.

There are always more proposals than resources allow for. The Implementation Plan will set out our priorities for measures, how funding sources will be used to deliver these, and timescales for development and delivery. The implementation plan will also set out plans for further policy and scheme development where concepts require further development.

A Monitoring and Evaluation Plan and Integrated Sustainability Assessment will continue to be iteratively developed to support the LTP and updated throughout the life of the plan. They will transparently

deemed to be significant, approval will be sought from WMCA Board. Where the decision to amend the strategy is considered to have a significant impact on a local community, local stakeholders will have an opportunity to comment through a targeted local consultation process.

Major reviews of the LTP will be undertaken periodically and linked to changes in local and national transport policy.

The WMCA's Strategic Transport Board will be responsible for overseeing delivery of the LTP on behalf of WMCA. At officer level, delivery will be overseen by Strategic Transport Officers Group (STOG), comprising managers from the seven metropolitan borough authorities with responsibilities for transport and TfWM's Executive Director.

Sustainability throughout plan implementation

Implementing the LTP policies will require a balance between maintenance and operation of the existing transport network alongside construction or enhancement of infrastructure. These developments have the potential to impact the environment and local communities and visitors to the affected area. We will ensure that throughout our design and implementation process we understand and take account of the potential impacts and, wherever possible, specify designs to avoid or mitigate them, or enhance them where appropriate.

Where intervention takes place, measures will be subject to the appropriate level of assessment by the relevant authority, adhere to the relevant legal framework and be reflective of the scale and nature of the project. This will ensure that we understand potential impacts and how these can be best avoided or mitigated, or enhanced where beneficial.

Dependent on the scheme, assessment will include Health Impact Assessment, Equalities Impact Assessment, Habitats Regulation Assessment and Environmental Impact Assessment. Where these statutory assessments are undertaken they will be guided by HM Treasury's Green Book and DfT Transport Appraisal Guidance.

We will work closely with partner organisations, including the local authorities to ensure that consideration of sustainability, including health and equality, is made at the earliest possible planning stage for schemes. We will identify the types of assessment that are appropriate for the scale and nature of the scheme at each stage of development and which organisation has responsibility for the assessment process.

This will allow for full consideration of requirements in Local Plans and required statutory processes as necessary.

In developing this LTP, we will have a presumption in

favour of working with partners to make net improvements to the local environment wherever possible and, as a minimum, will always follow the policies set out in this LTP to take every opportunity to protect and enhance the environment. These principles have been integrated within our 6 Big Moves.

For any measures that could potentially affect sites that are designated for nature conservation or for other reasons, such as geodiversity, we will appropriately assess any potential direct or indirect impact that may arise over the life span of LTP. We will mitigate and / or compensate for any impacts, in line with existing best practice and relevant legislation. This will include undertaking a Habitats Regulation Assessment (or equivalent) when necessary.

Environmental Management Plans (EMPs) will be prepared and implemented for all construction, refurbishment and maintenance contracts and will include the findings and suggested mitigation from any assessment made. The EMPs will consider material resource use, energy use, and other environmental issues relevant to the scheme, and will explain how risks and impacts will be mitigated, managed and addressed.



Embedding sustainability in decisions at all stages

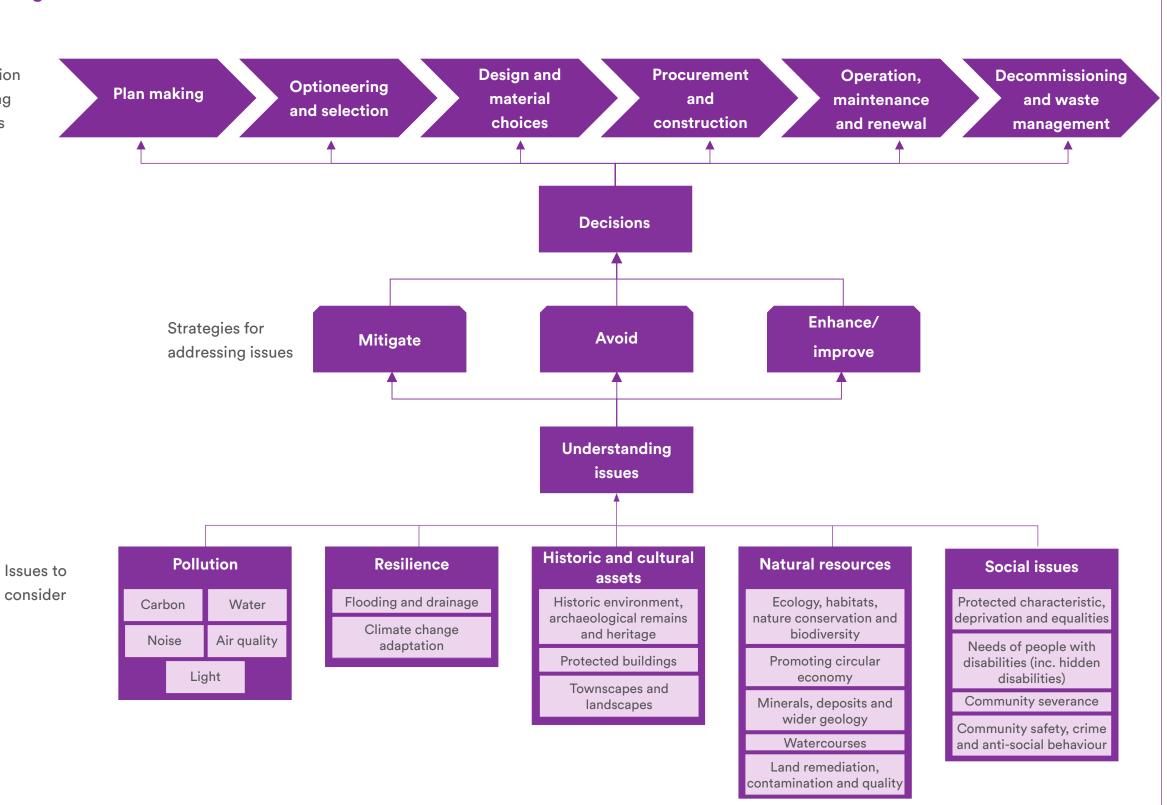
Decision

making

stages

Decisions throughout the development and operation of our transport system affect environmental, social and economic assets that must be protected and improved. This includes any "embedded" impacts such as carbon emissions associated with materials used for construction.

We will work closely with statutory and wider stakeholders to understand issues relating to key assets for sustainability and develop strategies to enhance and protect these through options to be considered and decisions to be made at all stages of LTP development and implementation (including scheme development and asset operation).



Reimagining transport in the West Midlands - WMLTP5 DRAFT Core Strategy

54

Working together

Whilst WMCA does have statutory responsibility to set the LTP for the area, it does not have direct responsibility for managing and operating most aspects of the transport system. Meeting our aims through delivering action will involve many partners.

WMCA, TfWM and the seven metropolitan borough authorities will continue to work together with local partners such as transport operators, with our neighbouring local authority partners, with our regional partners such as West Midlands Rail Executive and Midlands Connect, and with national partners such as Government and the national agencies responsible for transport functions to develop and deliver the LTP.

Ensuring that our transport system can support the wider objectives for growth, sustainability and quality of life in the region will mean working closely with those with responsibility for wider public outcomes, locally and beyond.

The successful delivery of the LTP will require other partners to deliver the policies and implementation proposals within it, reflecting them in their own plans. There are a number of delivery partners who are critical for delivering this LTP:

- The seven metropolitan borough authorities as highway, traffic and planning authorities.
- Local public transport operators who are responsible for running the buses, trams and trains our citizens use every day as well as emerging operators of shared mobility services (e.g. car clubs, and bike and e-scooter hire).
- National Highways, Network Rail and HS2 who are responsible for managing and developing the strategic road network and railways in the West Midlands.

Devolution and reform of responsibilities will enhance our voluntary partnerships, helping us to make best use of partners resources and ensuring we have the powers we need locally to achieve the best possible outcomes for the public.

Key Partners and Policies

This diagram highlights some of our key local, regional and national partners and the policies and plans that have influenced this LTP. In turn, we will continue to work with these partners to influence policy implementation and future policy development to take into account our approach to transport in the West Midlands.

Local Partner Policies WMCA Corporate Mayoral manifesto Local authority Strategy corporate plans and Strategic Economic Plan, strategies Local Plans and Local Industrial Strategy, Infrastructure Delivery and Plan for Growth HS2 Growth Plans Strategy Local Authority Local cycling and transport strategies walking infrastructure plans **Network Management Duty Plans Rights of Way Transport Asset** Improvemen⁻ Mayor of the West Mids Management Plans Plans Metropolitan Borough WM5G **District Authorities Birmingham Airport** Surface Access Strategy Local Enterprise Energy Capital **Partnerships** West Midlands Policing & Crime Plan nergency Services and Safer Travel Partnership WM Plan for Growth* WM Bus Alliance and **Transport Operators** Bus Alliance 50 Deliverables Birmingham Airport *to be published in 2022 Gove (particularly DfT) Core Cities

National Infrastructure

Assessment West Midlands and Chilterns Route Study

Local Transport Plan Guidance

Future of Transport Strategy Net Zero Strategy and Transport **Decarbonisation** Plan



Investment Pipeline

Prioritising and resourcing our efforts

TfWM and partners must use their resources across three broad areas of spend to ensure our transport system is working effectively:

- Maintenance and renewal maintaining assets to keep them performing and replacing them when they're at their end of life;
- Network enhancements schemes to make our transport system better;
- Service and concession delivery the day to day spending required to keep services and concessions going.

There are many sources of funding available to and used by WMCA to fund these activities:

- Transport Levy
- Maintenance block
- Capital grants
- Prudential borrowing
- Transport user fares, charges and fees
- Non-fare revenue sources (e.g. advertising, property)

We don't have complete discretion to use these funding sources for any activity – e.g. grants often come with conditions requiring the funding of particular projects and much of the transport levy has to be spent on the statutory English National Concessionary Travel Scheme (providing free bus passes for older and disabled people who qualify).

The Implementation Plan will set out a funding strategy for securing the resources required to deliver our implementation proposals.

Local transport relies heavily on funding from central Government. We will continue to make the case for investment in our region, and we will continue to push for better long-term security of funding and flexibility in how to invest it best in our region. TfWM and local authorities will continue to explore options to create locally raised revenues from the planning and transport system to be used to develop and improve the local transport network.

Ambitious programmes of investment will also require continued close working with our delivery partners to secure the skills and knowledge required.

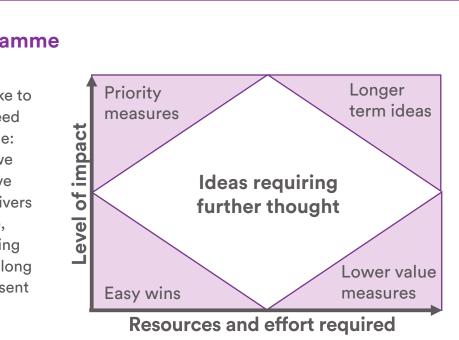
At the start of this LTP period, the UK will be emerging from the COVID-19 pandemic. It is likely that in the years to follow, public funding will be under pressure. We will need to think carefully how to best use funds available to enhance our network to greatest effect. However, we will make a strong case for increased revenue funding to support maintenance and renewal (which has already suffered a period of significant underinvestment owing to austerity policies) and public transport service delivery (noting that the pandemic will suppress demand for public transport for a number of years and services will be lost if any shortfall in fares is not made up in subsidy).

A balanced and impactful programme

There are lots of ideas for actions we can take to make our transport system better. But we need to make sure we have a balanced programme: this means that we need to make sure that we don't use all our resources on a few expensive big projects; we need a programme that delivers benefits today and helps support immediate, scalable behaviour change as well as focussing on building towards bigger change over the long term; and ultimately what we do must represent value for money for citizens.

Where there is flexibility over how resources can be used, resourcing of transport locally will be prioritised based on the following principles:

- We will prioritise critical functions to ensure servic our most vulnerable service users are protected ar ensure our core assets continue to function;
- We will maintain a balanced programme of measu delivering actions across the 6 Big Moves to ensur impacts are felt across our Motives for Change;
- We will seek to ensure as many benefit from our a as possible by ensuring delivery is felt across our r
- We will seek to make investments that provide go for money;
- We will have a balanced programme of short and I term activity; of measures that can be delivered qu



vices for and to	for immediate impacts, and investments that will take longer to develop and deliver; and
• sures ure • actions	We will minimise redundant work, seeking to "dig once" where possible and otherwise ensuring schemes include future planning to minimise disruption and costs when further schemes are progressed (for example where bus priority schemes may be upgraded to Sprint and/or West Midlands Metro in future).
r region; Jood value	We will coordinate schemes either to avoid excessive disruption to our networks or to capitalise on
d long- quickly	opportunities to reduce costs where multiple schemes can be delivered simultaneously nearby (without excessive disruption)

